Appendix A Designated Sites Maps

European Sites within 15km of JCS area Norfolk County Council KEY: 2km buffer of site **Vulnerability Maps** County Hall Martineau Lane Figure 1: Benacre to Easton Bavents (SAC/SPA) Norwich **NR12SG** 1km buffer from orange zone boundary Strategic Growth locations Tel: 01603 222143 Compiled by NBIS/NCC April 2009 Fax: 01603 223219 Hales Hall Saxlingham Hat Maypole Green 1332 Green Hempnall Thwaite Toft Monks Wheatacre St Mary Kirby Woodton Euroscope Cane Stockton Hempnall Camps Heath? Burgh Hedenham Green 136 Fritton St Peter Aldeby Topcroft Oulton Broad Silver Geldeston Ellingham Kirby. thorpe Lundy Green Broome Topcroft Street Row Green Kirkley ? ⋒☆ Ditchingham Gillingham Shelton Green Shipmeadow Pakefield Barnby A146 Mettinghams BECCLES Hardwick Carlton Earsham Denton Colville Barsham Worlingham | North Cove Gisleham North Green Mutford -BUNGAY A144 Ringsfield Weston Hulver Rushmere Green Ilketshall Street Flixton Alburgh St Andrew Ringsfield Kessingland Ellough liketshall Piccadilly Corner Comer St Margaret ham Homersfield Wortwell /lari St Margaret Sotterley Redisham High Street Benacre South Elmham St Michael Redenhall Ilketshall Shadingfield South Elmham Cuckold's Gree -Brampton Sta-St Cross Mendham South Elmham STON Stone Street All Saints Brampton Brampton 146 South Elmham Stoven Withersdale Street Common Covehithe Mill Common Rumburgh South Cove St James Westhall Weybread Spexhall South Elmham Barnaby Green Ugg Metfield Metfield Common kdish Wissett Wangford Linstead Broadway Revdon Chediston Parva Sotherton Fressinafield leham? Holton / Corner Litt4 \5ittingham 9 0 **Wingfield** Blyford SOUTHWOLA HALESWORTH Mells kilometres Cratfield Cookley Wenhaston This map is based upon Ordnance Survey material with the permission of Ordnance Blythburgh Survey on cehalf of the Controller of Her Majesty's Stationery Office @ Crown Copyrig Blackheath Pixey Green Unauthorised reproduction infringes Crown Copyright and may lead to prosecution or civil proceedings. Norfolk County Council. Licence No: 100019340. 2008 Huntingfield Stradbroke Norfolk County Council

Figure 2: Breckland (SAC/SPA)

Compiled by NBIS/NCC April 2009

KEY:

European Sites within 15km of JCS area

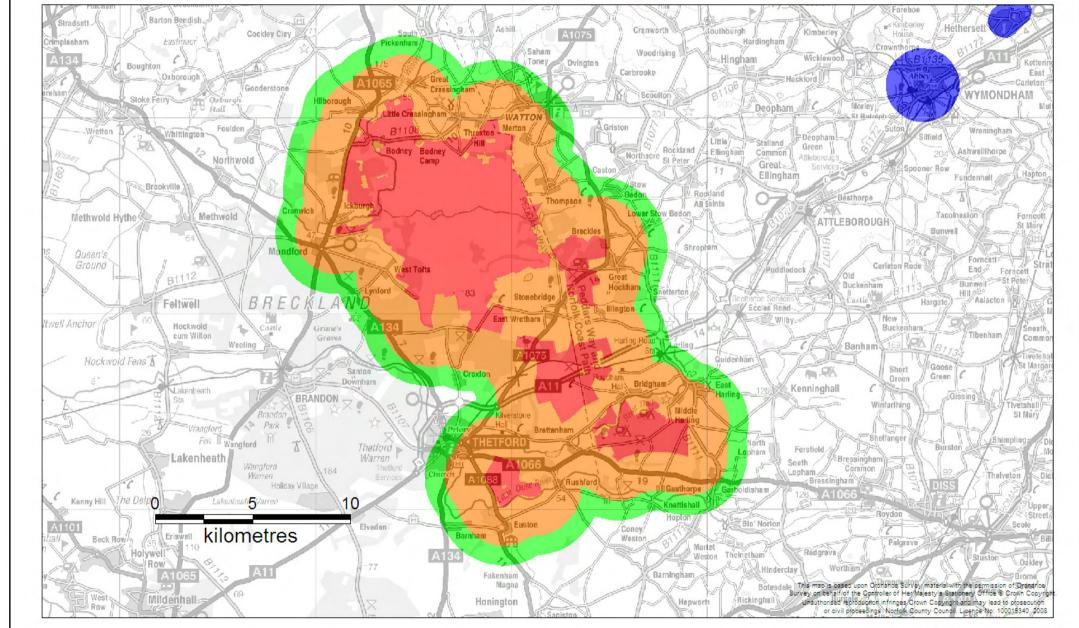
1km buffer from orange zone boundary

2km buffer of site

Strategic growth locations

Norfolk County Council County Hall Martineau Lane Norwich

NR1 2SG Tel: 01603 222143 Fax: 01603 223219



European Sites within 15km of JCS area 2km buffer of site Norfolk County Council KEY: **Vulnerability Maps** County Hall Martineau Lane Figure 3a: Broadland/Broads -south (SAC/SPA/Ramsar) AND Breydon Water (SPA/Ramsar) Norwich 1km buffer from orange zone boundary Strategic growth locations **NR12SG** Tel: 01603 222143 Compiled by NBIS/NCC April 2009 Fax: 01603 223219 Clippesby St Michael South Walsham **Panxworth** Plumstead Mauth FORT Cargate Upton Caiste Green rowston Thorpe End Caister Burlingham ngwood Damgate 1 St⁷Andrew Brundal 1 Halvergate Tunstal Marshes Halvergate St Mary Newton BuckenhamBurlingham Kirby Bedon Hassingham Wickhampton Nelso Burgh Bramerton inghall Southwood Freethorpe Castle Framingham Rockland St Mary Pigot Framingham Cantley Limpenhoe Gorle Earl -Hobland Ashby St Mary Reedham Poringland Upper Thurton Stoke Langley Street

Chedgrave

≤ Norton ≥

Three

Loddon Subcourse

Howe

Shotesham

nan

nghar

ergate

Brooke

3.5

kilometres

Sisland

Seething

Mundham

Blundeston

This map is based upon Ordnance Survey majoria, with the permission of Ordnance Survey on behalf of the Controller of Her Majesty's Stationery Office & Crown Copyrig

Unauthorised reproduction infringes Grown Gopyright and may read to prosecution or divil proceedings. Norfolk County Council, Libenbe No: 100019340, 2003

Priory

Herringfleet

hurlton

Thorpe

Ho

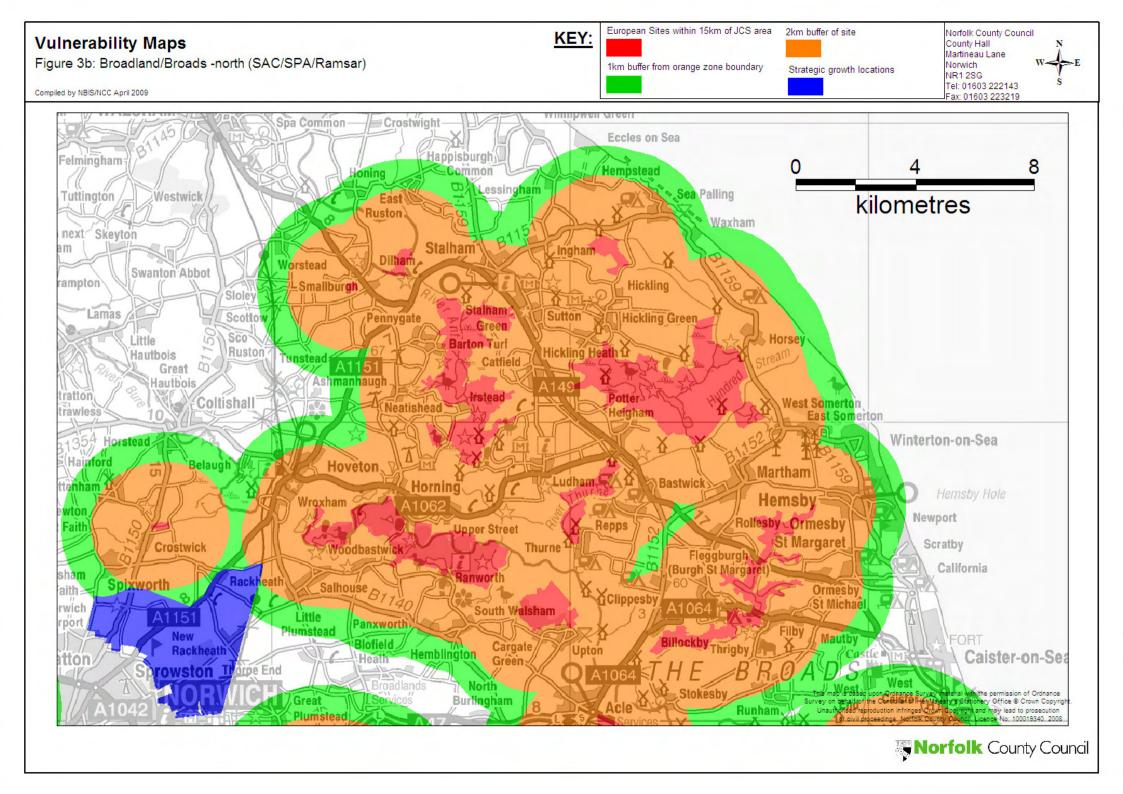


Figure 4: Great Yarmouth North Denes (SPA) AND Winterton-Horsey Dunes (SAC)

Compiled by NBIS/NCC April 2009

KEY:

European Sites within 15km of JCS area 2km buffer of site

1km buffer from orange zone boundary Strategic growth locations

Norfolk County Council County Hall Martineau Lane Norwich NR1 2SG Tel: 01603 222143 Fax: 01603 223219



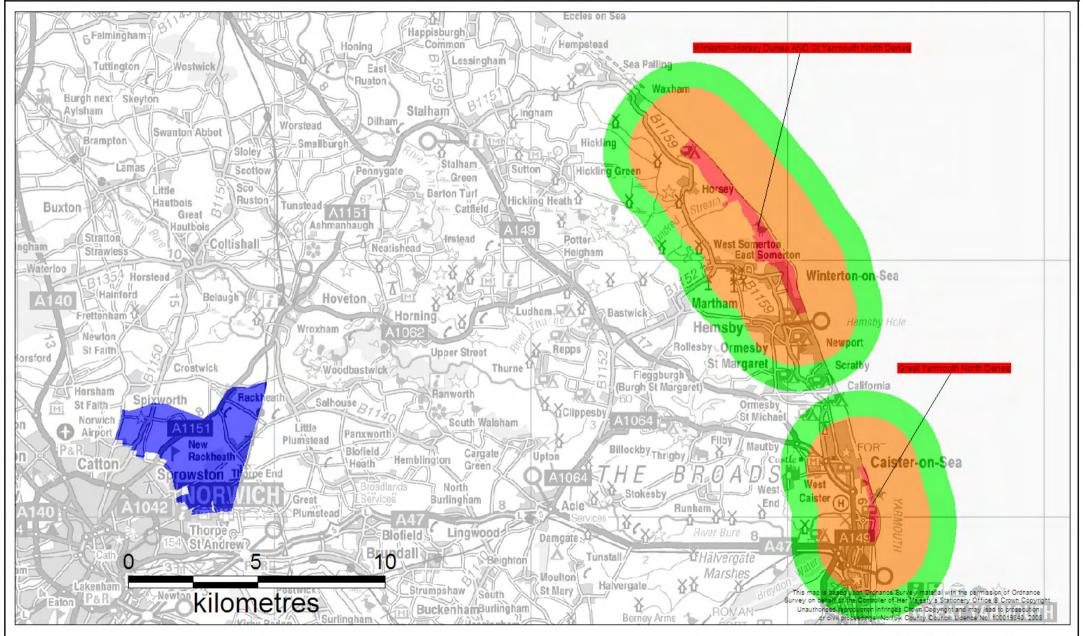


Figure 5: Minsmere-Walberswick (SPA/Ramsar)

Compiled by NBIS/NCC April 2009

KEY:

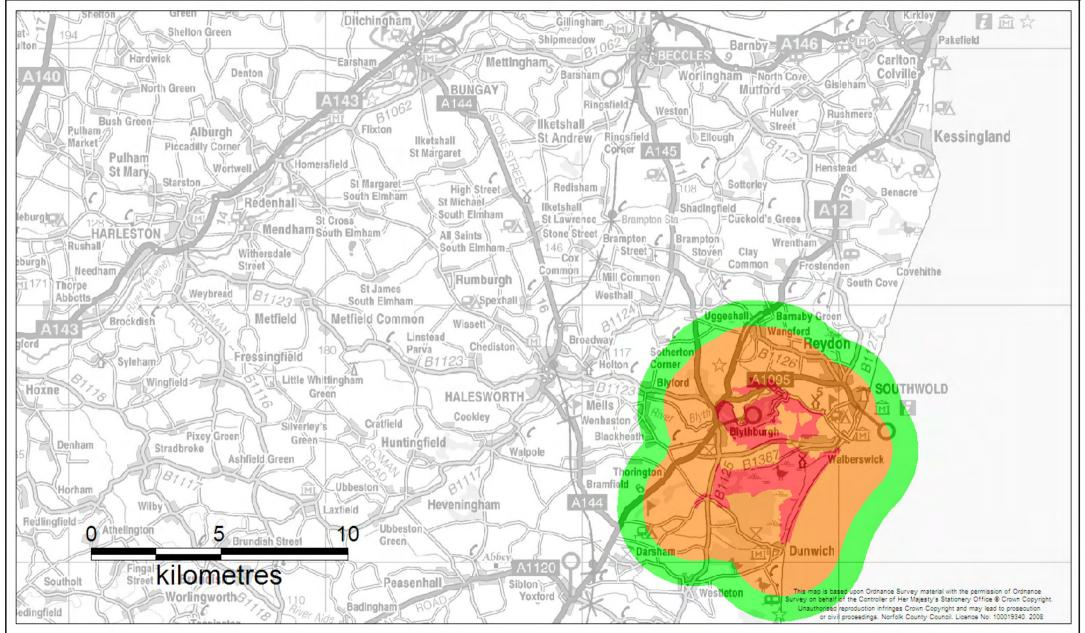
European Sites within 15km of JCS area 2km buffer of site

1km buffer from orange zone boundary Strategic growth locations

Norfolk County Council County Hall Martineau Lane Norwich NR1 2SG Tel: 01603 222143

Fax: 01603 223219





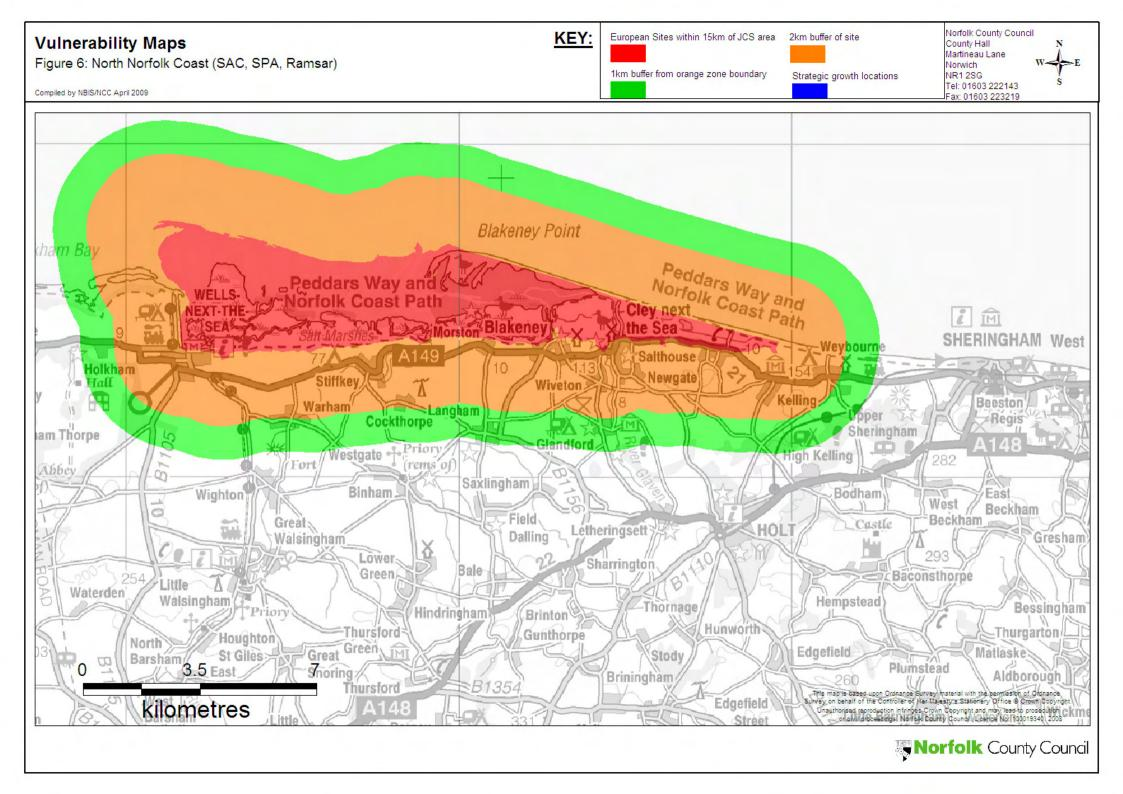


Figure 7: Wash (SAC, SPA, Ramsar)

Compiled by NBIS/NCC April 2009

KEY:

European Sites within 15km of JCS area

1km buffer from orange zone boundary Strategic growth locations

2km buffer of site

Norfolk County Council County Hall Martineau Lane Norwich

NR1 2SG Tel: 01603 222143 Fax: 01603 223219

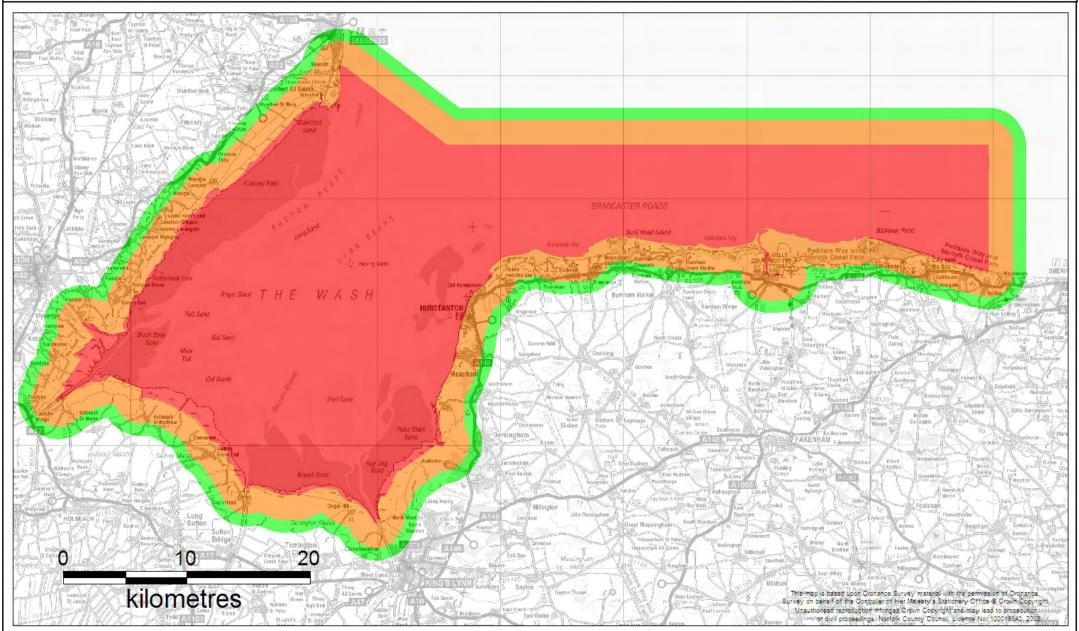


Figure 8a: Norfolk Valley Fens -north (SAC)

Compiled by NBIS/NCC April 2009

KEY:

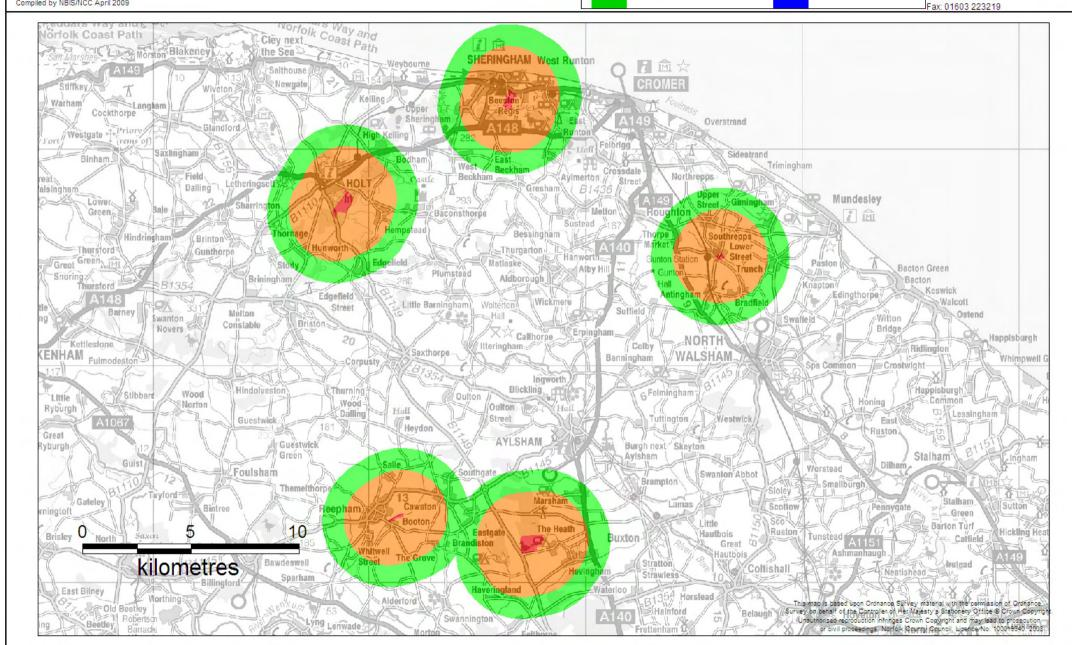
European Sites within 15km of JCS area

1km buffer from orange zone boundary

2km buffer of site Strategic growth locations

Norfolk County Council County Hall Martineau Lane Norwich NR1 2SG Tel: 01603 222143





Norfolk County Council KEY: European Sites within 15km of JCS area 2km buffer of site **Vulnerability Maps** County Hall Martineau Lane Figure 8b: Norfolk Valley Fens - south (SAC) Norwich 1km buffer from orange zone boundary NR1 2SG Strategic growth locations Tel: 01603 222143 Compiled by NBIS/NCC April 2009 Fax: 01603 223219 Weston Dunham St Falth Green Norwich Ringland Drayton Taverham Great Great Hockering Palgrave Fransham Hellesdon Honingham Little Dunham Cattor Searnin Mattishall Burgh Sporle Costessey Mattishall Tuddenham Fransham Greer Daffy Green Jvy Todd Necton Marlingford Westfield Shipdham Letton Green Holme Hale Sarvestone Wramplingham? Pickenham Carleton Forehoe Kimberley Ashill Cranworth Southburgh A1075 Caistor Saham Woodrising St Edmund Carbrooke Hackford WYMONDHAM Mulbartor Morley Deopham Holy Cross WATTON Merton Wreningham Threxton Shotes Little Stalland Newton Flotman Bodney Bodney Rockland Ellingham Common Ashwellthorp Greats Nethergate Ellingham Fundenhall axlingham Saxlingham Besthorpe Green lekburgh Hempnall Tacolneston ATTLEBOROUG Bunwell Breckles Green / Michael Stratton Silver Carleton Rode West Tofts Forncett Morningthorpe Lundy Green Bunwell Hockham Green Snetter Stonebridge Illington This map is based upon Ordnance Survey material with the permission of Ordnance Survey on pehalf of the Controller of Her Majesty's Stationery Office & Crown Copyright kilometres Buckenha Unauthoused debroduction infringes Crown Copyright and may lead to prosecution of givin groppedings. Norfolk County Council. Licence No. 100019340. 2008

Norfolk County Council KEY: European Sites within 15km of JCS area 2km buffer of site **Vulnerability Maps** County Hall Martineau Lane Figure 9: Overstrand Cliffs (SAC) Norwich 1km buffer from orange zone boundary NR1 2SG Strategic growth locations Tel: 01603 222143 Compiled by NBIS/NCC April 2009 Fax: 01603 223219 SHERINGHAM West Runton, Overstrand Runton Sidestrand Trimingham West Beckham Crossdale Northrepps Beckham is Aylmerton Gresham B1436 Upper Mundesley Gimingham Street Metton Roughton Baconsthorpe **IMI** Sustead Bessingham Thorpe Southrepps Market Lowe Thurgarton Street Hanworth **Gunton Station** Matlaske: Paston Alby Hill **Bacton Green** Trunch Gunton lumstead Aldborough Bacton Knapton Keswick Antingham Edingthorpe Wickmere Walcott Bradfield ningham Wolterton Suffield Ostend Witton Swafield 3.5 Bridge Erpinghan Happisburgh Colby Ridlington kilometres Banningham This mad is based upon Ordnance Survey material with the permission of Ordnance Gre Survey on behalf of the Controller of Her Majesty's Stationery Office ® Ordnan Copyright. Spa Common Unauthorised reproduction infringes Crown Copyright and may lead to prosecution or civil proceedings. Norfolk County Council. Licence No: 1000 19340: 2008

Figure 10: Paston Great Barn (SAC)

Compiled by NBIS/NCC April 2009

KEY:

European Sites within 15km of JCS area

5km buffer from orange zone boundary

Strategic growth locations

10km buffer of site

Norfolk County Council County Hall Martineau Lane Norwich NR1 2SG Tel: 01603 222143 Fax: 01603 223219



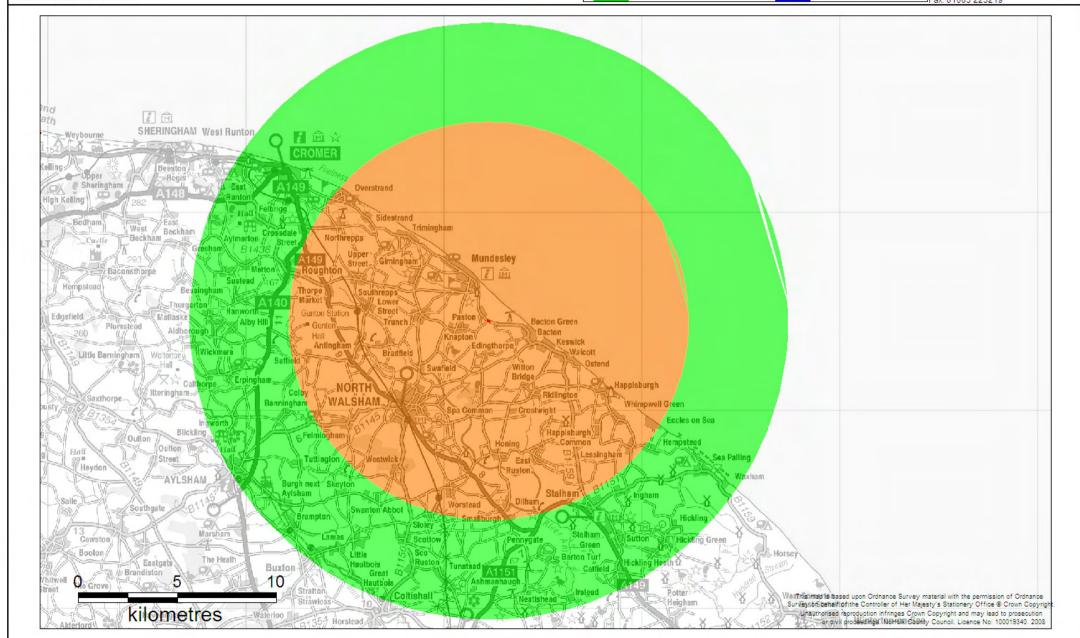


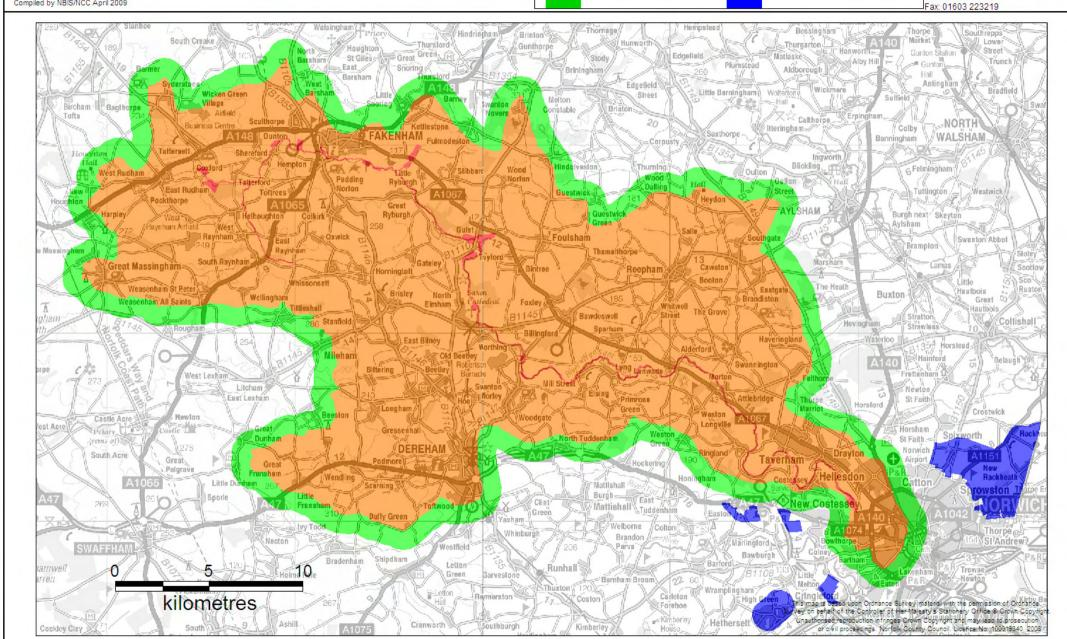
Figure 11: River Wensum (SAC)

Compiled by NBIS/NCC April 2009

KEY:

European Sites within 15km of JCS area River Wensum hydrometric catchment buffer 1km buffer from orange zone boundary Strategic growth locations

Norfolk County Council County Hall Martineau Lane Norwich NR1 2SG Tel: 01603 222143



Norfolk County Council KEY: European Sites within 15km of JCS area 2km buffer of site **Vulnerability Maps** County Hall Martineau Lane Figure 12: Redgrave and South Lopham Fens (Ramsar) AND Waveney and little Ouse Fens Norwich 1km buffer from orange zone boundary NR1 2SG Strategic growth locations (SAC) Tel: 01603 222143 Compiled by NBIS/NCC April 2009 Fax: 01603 223219 41075 700 Quidenham Goose Short Croxton Roudham Green Green Bridgham East Hall? Kenninghall Harling == Gissi arthing Middle Kilverstone Harling Brettenham Shelfanger North HETFORI Burston **Fersfield** Lopham Bressingham A1066 South Lophan Church Ouse River Rushford A1088 ressingham Gasthorpe Garboldisham Knettishall Roydon Hopton Blo' Norton Euston Barnham Palgrave Market Redgrave A134 Thelnetham Weston Wortham Hinderclay Barningham Fakenham Thrandeston Magna Botesdale Burgate Rickinghall Honington Hepworth Sapiston 16 Mellis Candle Street Bardwell? Yaxley Wattisfield kilometres Thornham Stanton Allwood Co Thorpe

Troston

This map is based upon Ordnance Survey material with the permission of Ordnance Survey on behalf of the Controller of Her Majesty's Stationery Office & Crown Copyrig

Unauthorised reproduction infringes Crown Copyright and may lead to prosecution of civil proceedings. Norfolk County Council Licence No. 1009 19340, 2008

Green