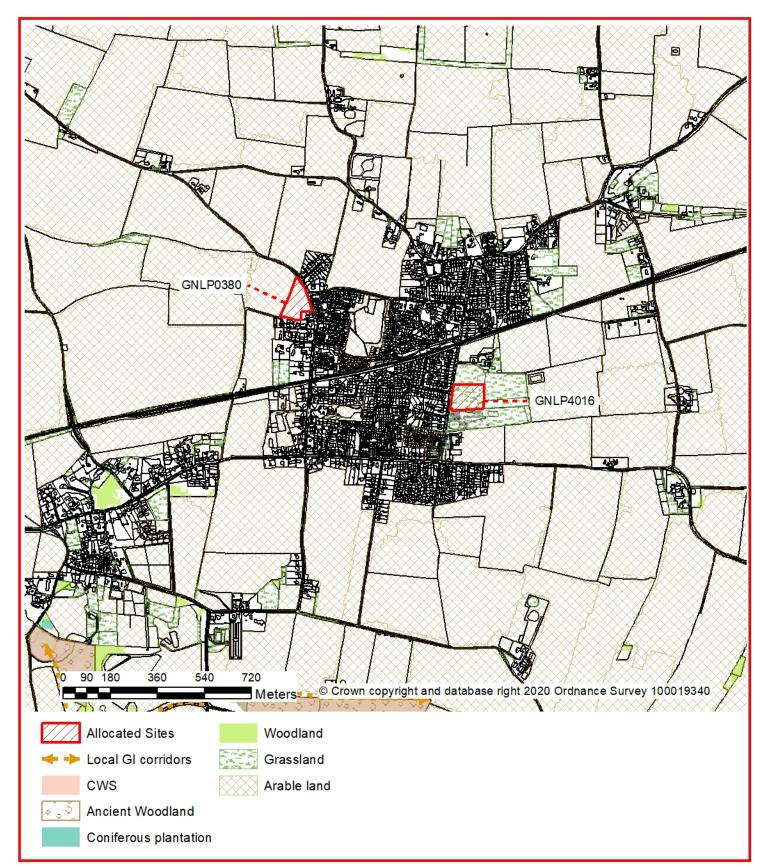
Lingwood Biodiversity

Site Reference: GNLP0380 GNLP4016

Location: West of Blofield Road and east of Station Road, Lingwood

Allocation: 30 dwellings, 30 dwellings

Area: 1.05 Ha, 1.19 Ha Date created: 25/01/21 N 1:14,470 at A4



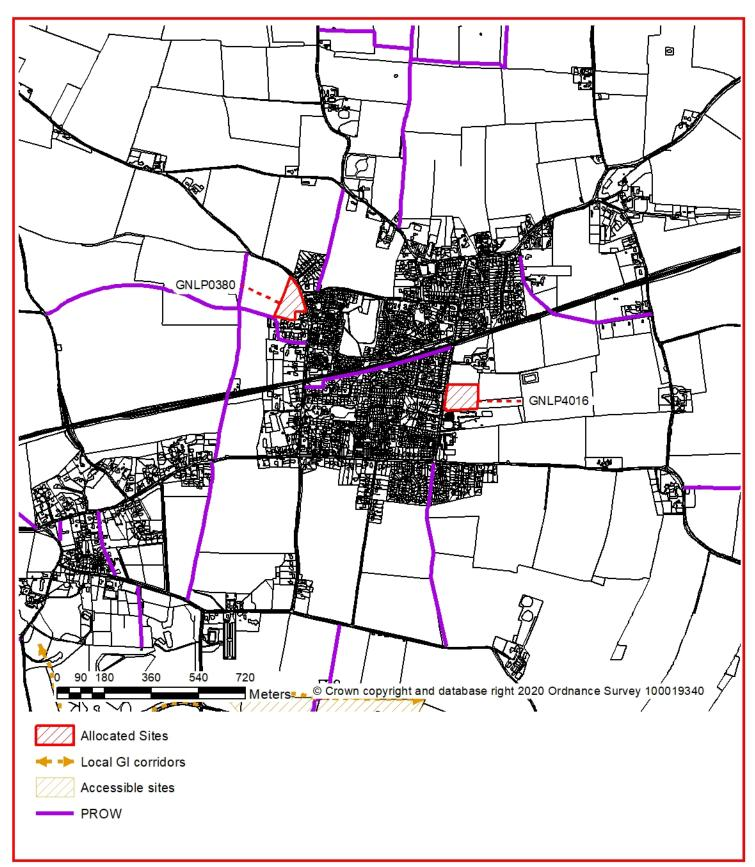
Lingwood Green Infrastructure

Site Reference: GNLP0380 GNLP4016

Location: West of Blofield Road and east of Station Road, Lingwood

Allocation: 30 dwellings, 30 dwellings

Area: 1.05 Ha, 1.19 Ha Date created: 25/01/21 N 1:14,470 at A4



Lingwood Historic Environment

Site Reference: GNLP0380 GNLP4016

Location: West of Blofield Road and east of Station Road, Lingwood

Allocation: 30 dwellings, 30 dwellings

Area: 1.05 Ha, 1.19 Ha Date created: 25/01/21 N 1:14,470 at A4



MARSHAM Biodiversity

Site Reference: GNLP2143

Location: South of Le Neve Road

Allocation: Mixed use development 25-35 dwellings plus extension to cemetery

Area: 1.97 Ha

Date created: 29/09/20



GNLP2143 55 110 © Crown copyright and database right 2020 Ordnance Survey 100019340 Site Boundary Coniferous plantation Local GI corridors Woodland **CWS** Grassland Heathland Arable land Wetland

MARSHAM Green Infrastructure

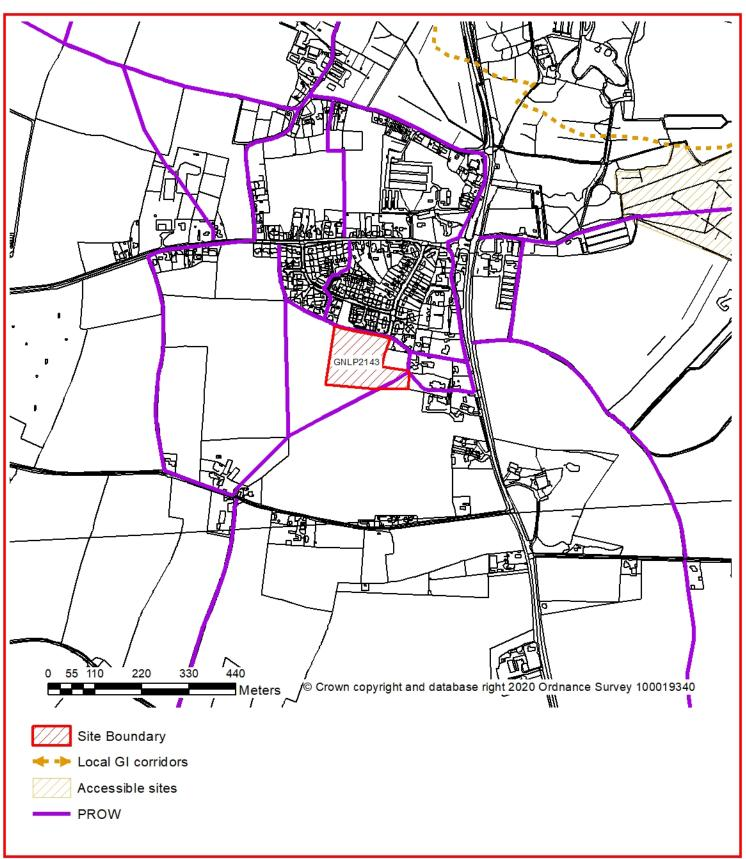
Site Reference: GNLP2143

Location: South of Le Neve Road

Allocation: Mixed use development 25-35 dwellings plus extension to cemetery

Area: 1.97 Ha

1:8,891 Date created: 29/09/20 at A4



MARSHAM Historic Environment

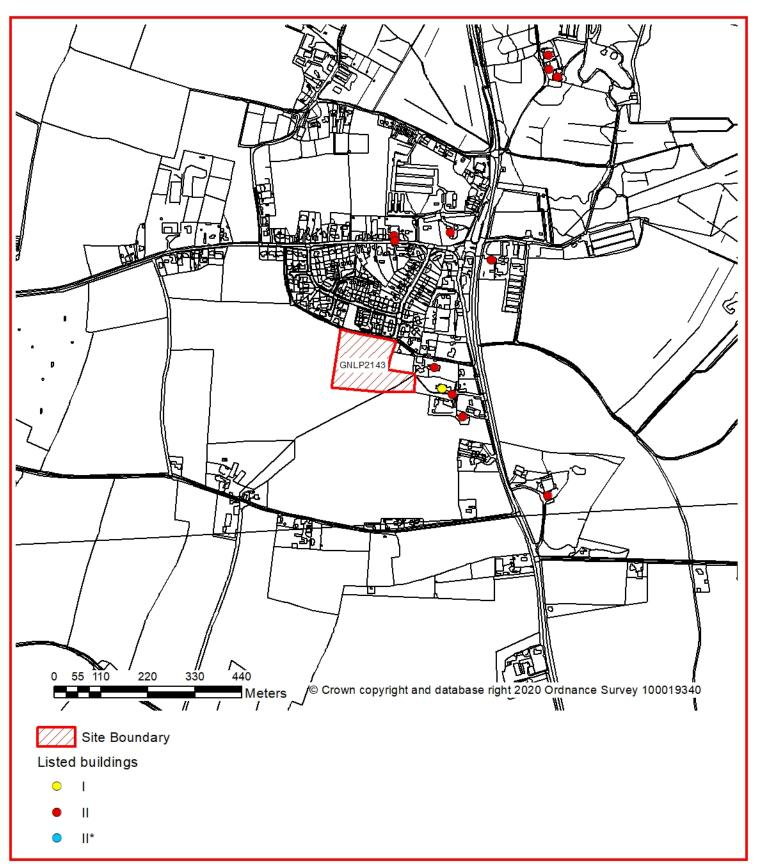
Site Reference: GNLP2143

Location: South of Le Neve Road

Allocation: Mixed use development 25-35 dwellings plus extension to cemetery

Area: 1.97 Ha

1:8,891 Date created: 29/09/20 at A4



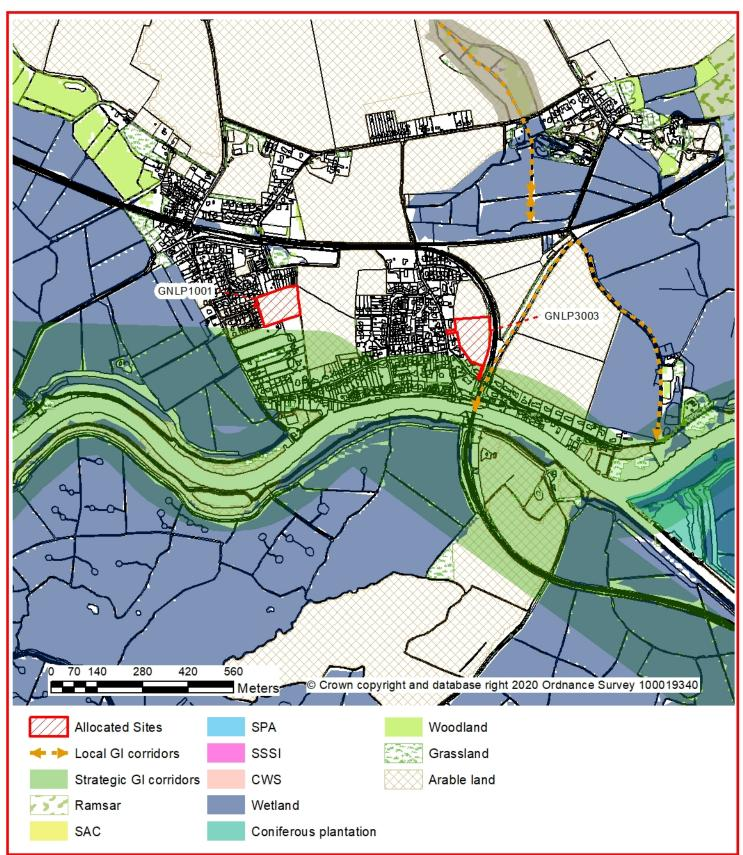
Reedham Biodiversity

Site Reference: GNLP1001 GNLP3003

Location: Land to the east of Station Road, Mill Road

Allocation: 20-30 dwellings, 20-30 dwellings

Area: 1.10 Ha, 1.30 Ha Date created: 25/01/21 N 1:11,609 at A4



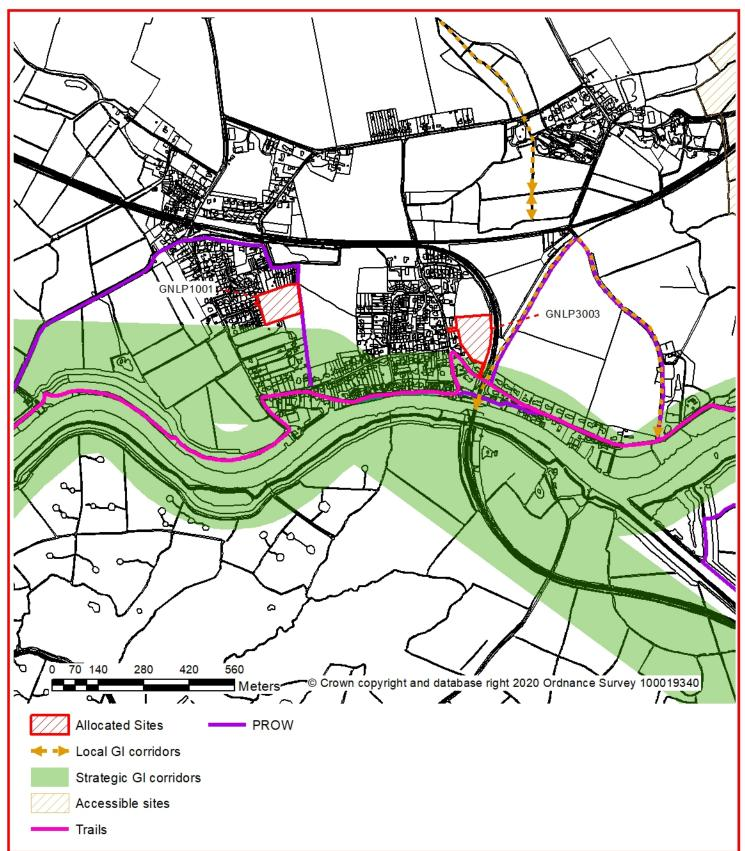
Reedham Green Infrastructure

Site Reference: GNLP1001 GNLP3003

Location: Land to the east of Station Road, Mill Road

Allocation: 20-30 dwellings, 20-30 dwellings

Area: 1.10 Ha, 1.30 Ha Date created: 25/01/21 1:11,609 at A4



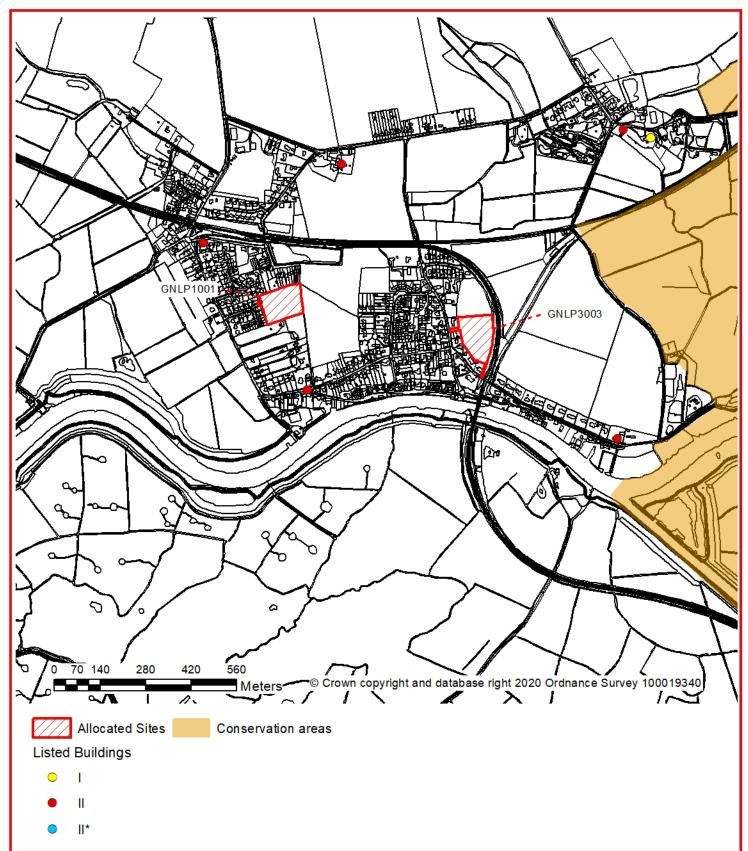
Reedham Historic Environment

Site Reference: GNLP1001 GNLP3003

Location: Land to the east of Station Road, Mill Road

Allocation: 20-30 dwellings, 20-30 dwellings

Area: 1.10 Ha, 1.30 Ha Date created: 25/01/21 1:11,609 at A4



Salhouse, Woodbastwick & Ranworth Biodiversity

Site Reference: GNLP0188

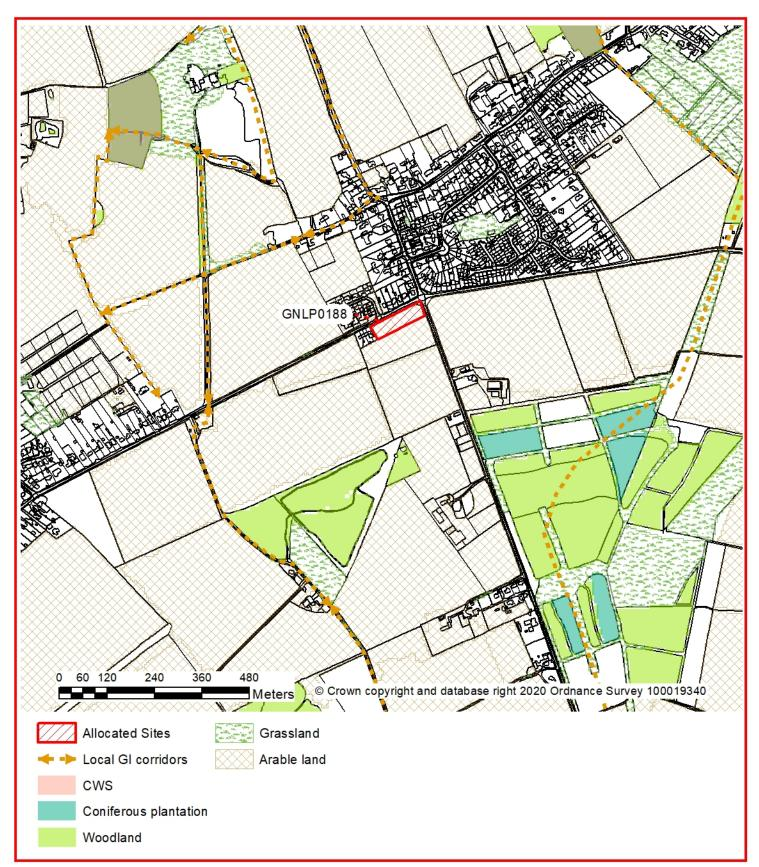
Location: Site adjoining Norwich Road

Allocation: 12-15 dwellings

Area: 0.52 Ha

Date created: 25/01/21

N 1:9,557 at A4



Salhouse, Woodbastwick & Ranworth Green Infrastructure

Site Reference: GNLP0188

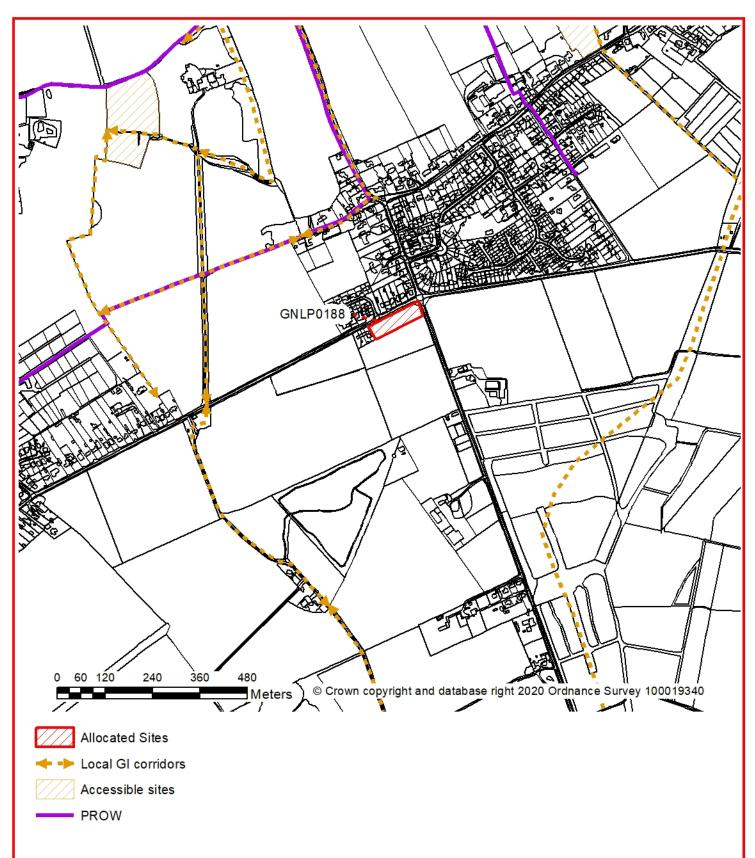
Location: Site adjoining Norwich Road

Allocation: 12-15 dwellings

Area: 0.52 Ha

Date created: 25/01/21

N 1:9,557 at A4



Salhouse, Woodbastwick & Ranworth Historic Environment

Site Reference: GNLP0188

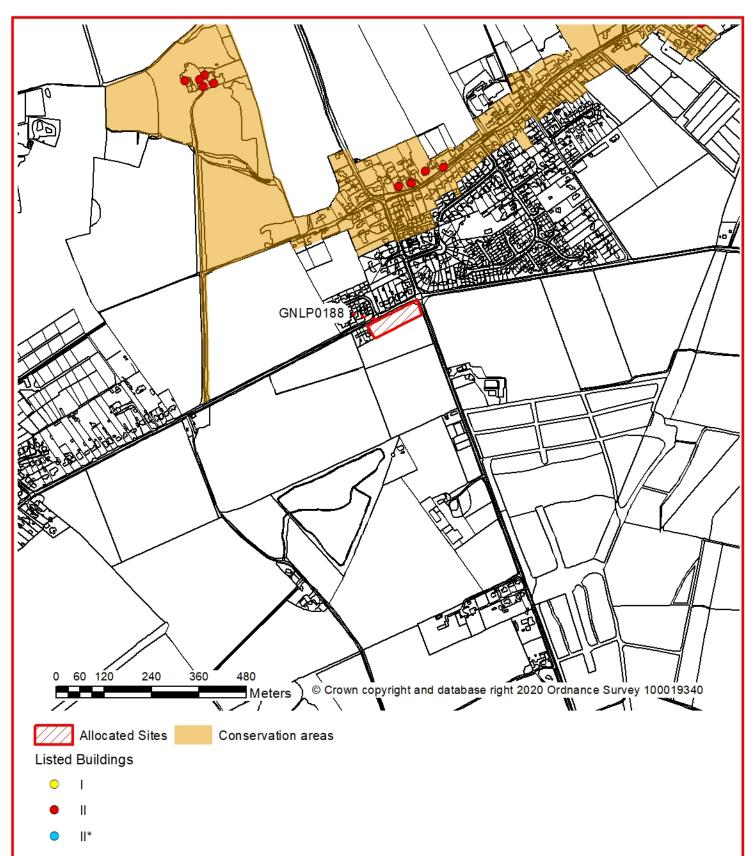
Location: Site adjoining Norwich Road

Allocation: 12-15 dwellings

Area: 0.52 Ha

Date created: 25/01/21

N 1:9,557 at A4



South Walsham Biodiversity

Site Reference: GNLP0382 SWA1

Location: Land north of Chamery Hall Lane, land to the rear of Burlingham Road/St Marys Close

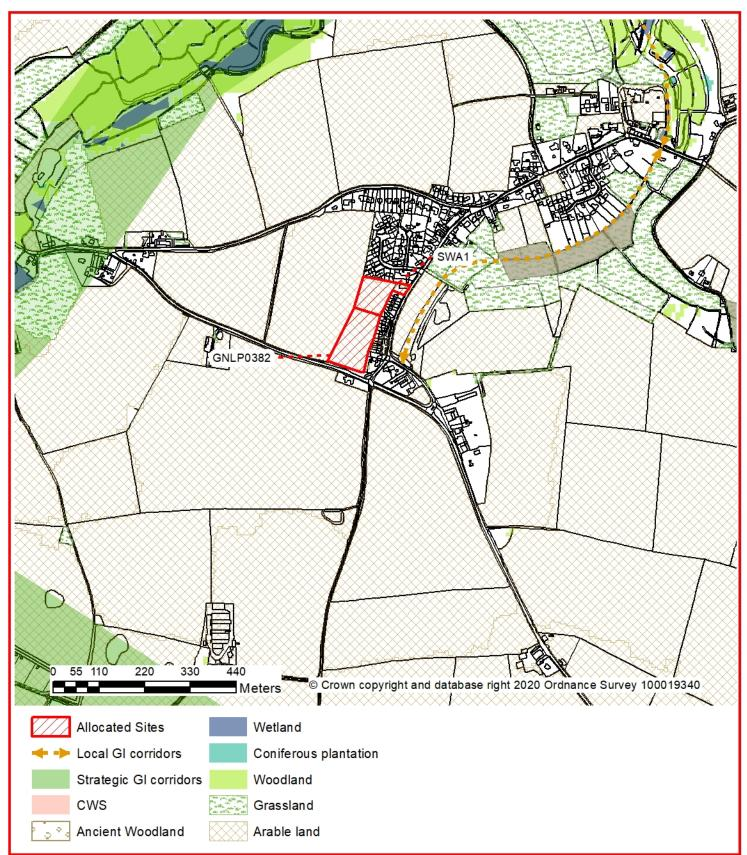
Allocation: 25 dwellings, 20 dwellings

Area: 1.12 Ha, 0.68 Ha

Date created: 25/01/21

1:9,107

at A4



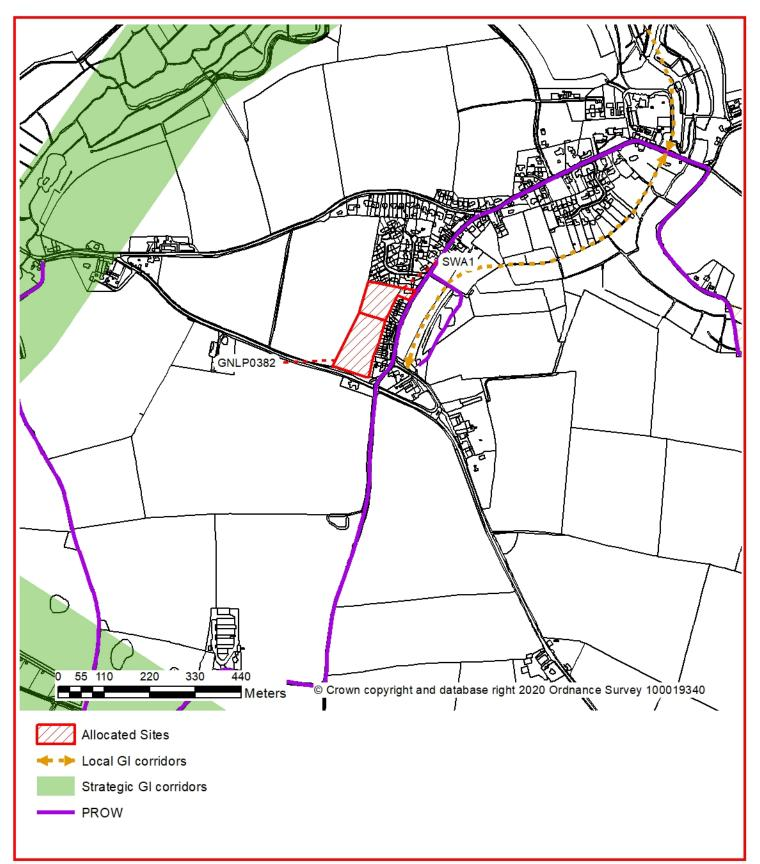
South Walsham Green Infrastructure

Site Reference: GNLP0382 SWA1

Location: Land north of Chamery Hall Lane, land to the rear of Burlingham Road/St Marys Close

Allocation: 25 dwellings, 20 dwellings

Area: 1.12 Ha, 0.68 Ha 1:9,107
Date created: 25/01/21 at A4



South Walsham Historic Environment

Site Reference: GNLP0382 SWA1

Location: Land north of Chamery Hall Lane, land to the rear of Burlingham Road/St Marys Close

Allocation: 25 dwellings, 20 dwellings

Area: 1.12 Ha, 0.68 Ha 1:9,107
Date created: 25/01/21 at A4

