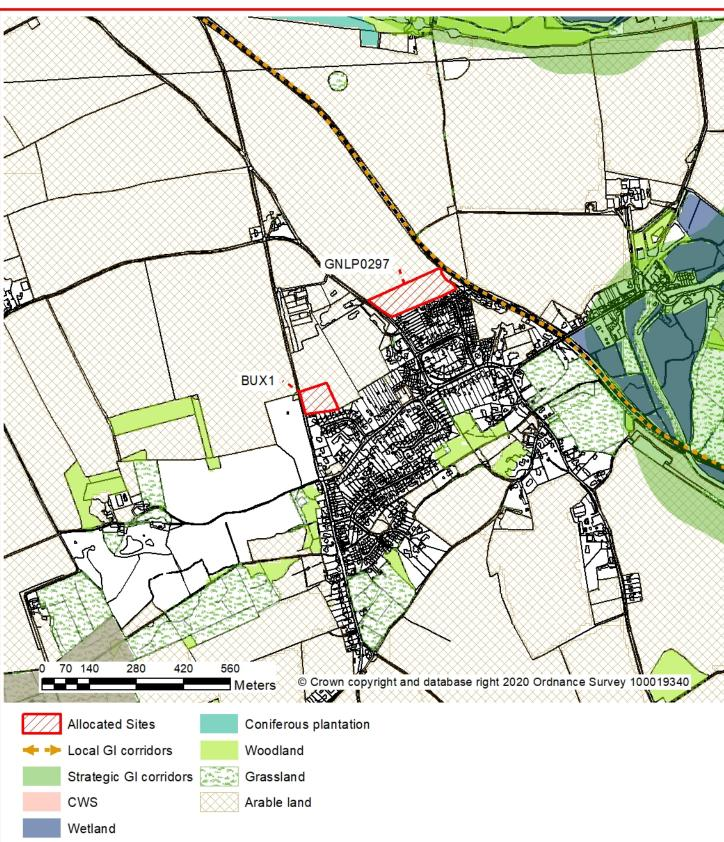
1:11,250

at A4

Buxton with Lamas & Brampton Biodiversity

Site Reference: GNLP0297 BUX1 Location: Land to the east of Aylsham Road, Land east of Lion Road Allocation: 40 dwellings, 20 dwellings Area: 1.68 Ha, 0.70 Ha Date created: 25/01/21

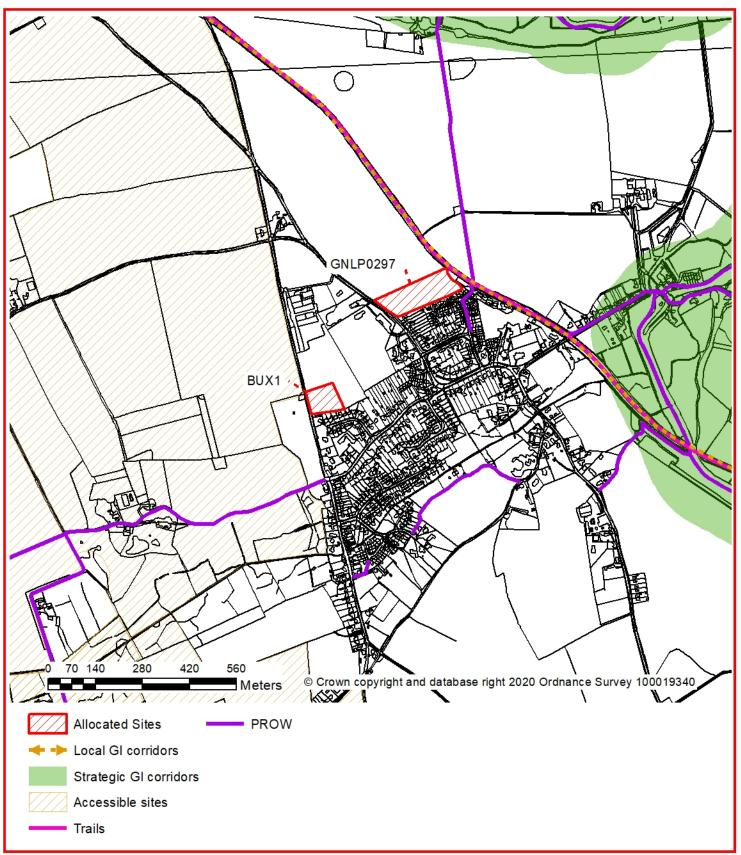


1:11,250

at A4

Buxton with Lamas & Brampton Green Infrastructure

Site Reference: GNLP0297 BUX1 Location: Land to the east of Aylsham Road, Land east of Lion Road Allocation: 40 dwellings, 20 dwellings Area: 1.68 Ha, 0.70 Ha Date created: 25/01/21

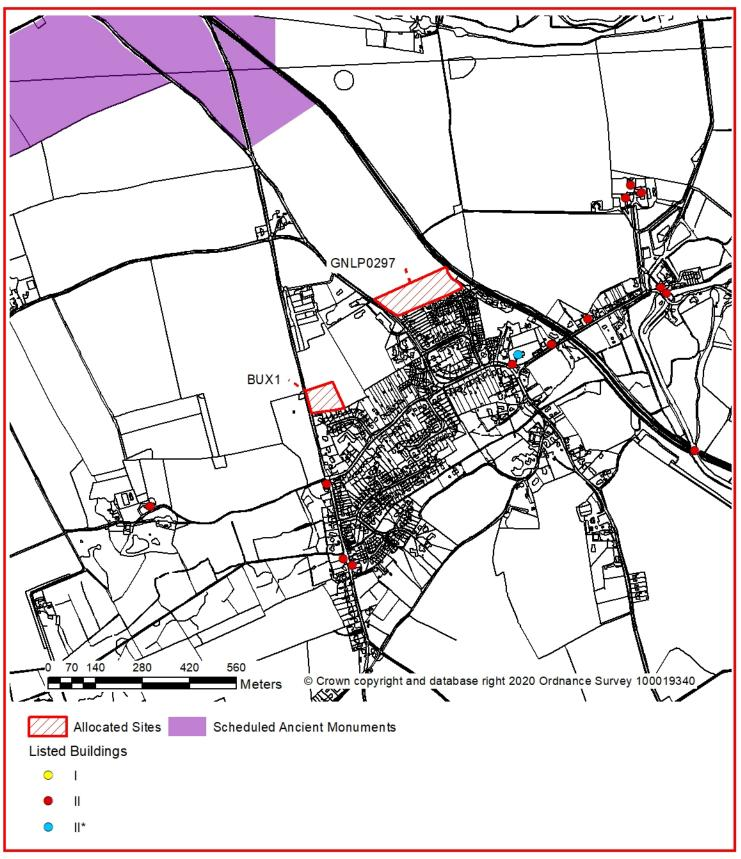


1:11,250

at A4

Buxton with Lamas & Brampton Historic Environment

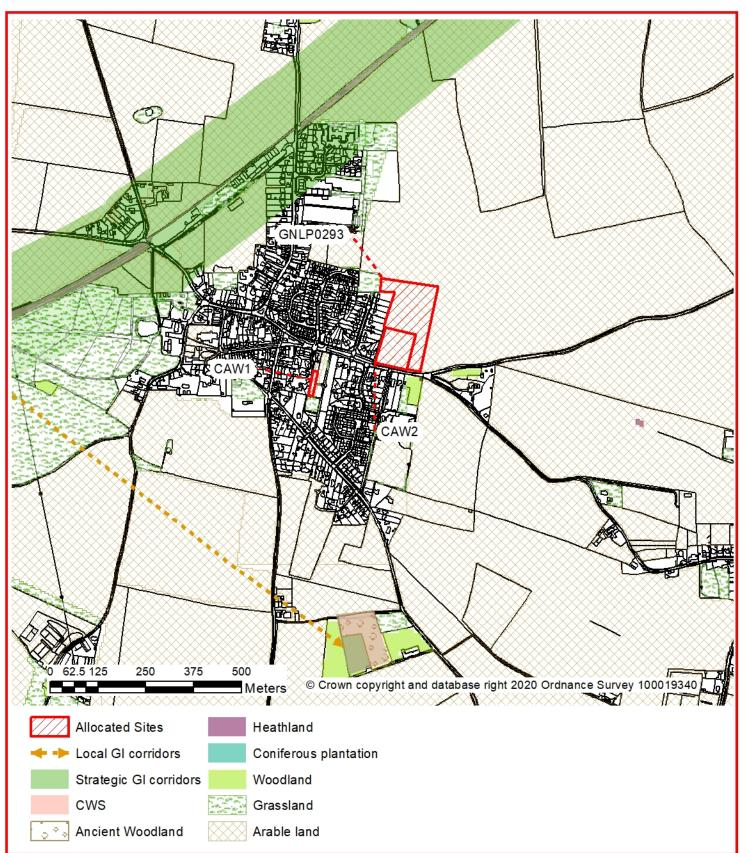
Site Reference: GNLP0297 BUX1 Location: Land to the east of Aylsham Road, Land east of Lion Road Allocation: 40 dwellings, 20 dwellings Area: 1.68 Ha, 0.70 Ha Date created: 25/01/21



Cawston Biodiversity

Site Reference: GNLP0293 CAW1 CAW2 Location: See attached information sheet Allocation: See attached information sheet Area: See attached information sheet Date created: 25/01/21

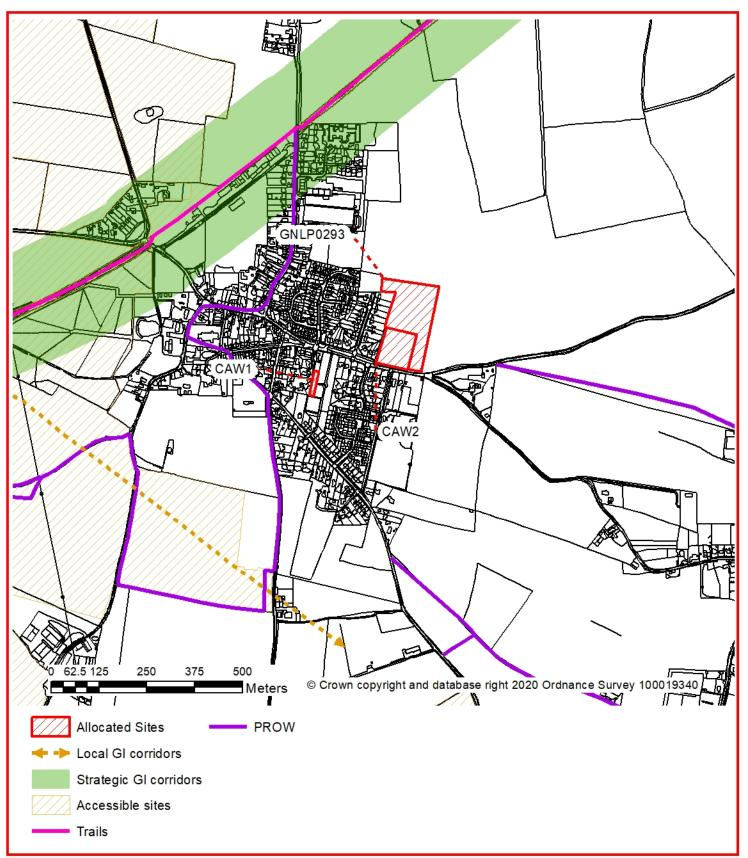




Cawston Green Infrastructure

Site Reference: GNLP0293 CAW1 CAW2 Location: See attached information sheet Allocation: See attached information sheet Area: See attached information sheet Date created: 25/01/21

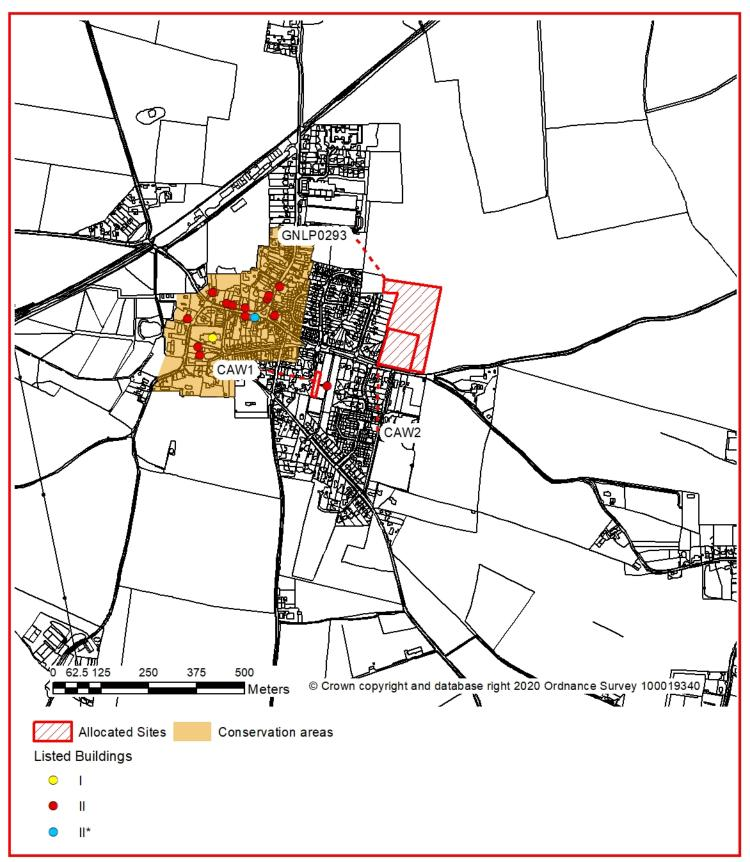




Cawston Historic Environment

Site Reference: GNLP0293 CAW1 CAW2 Location: See attached information sheet Allocation: See attached information sheet Area: See attached information sheet Date created: 25/01/21

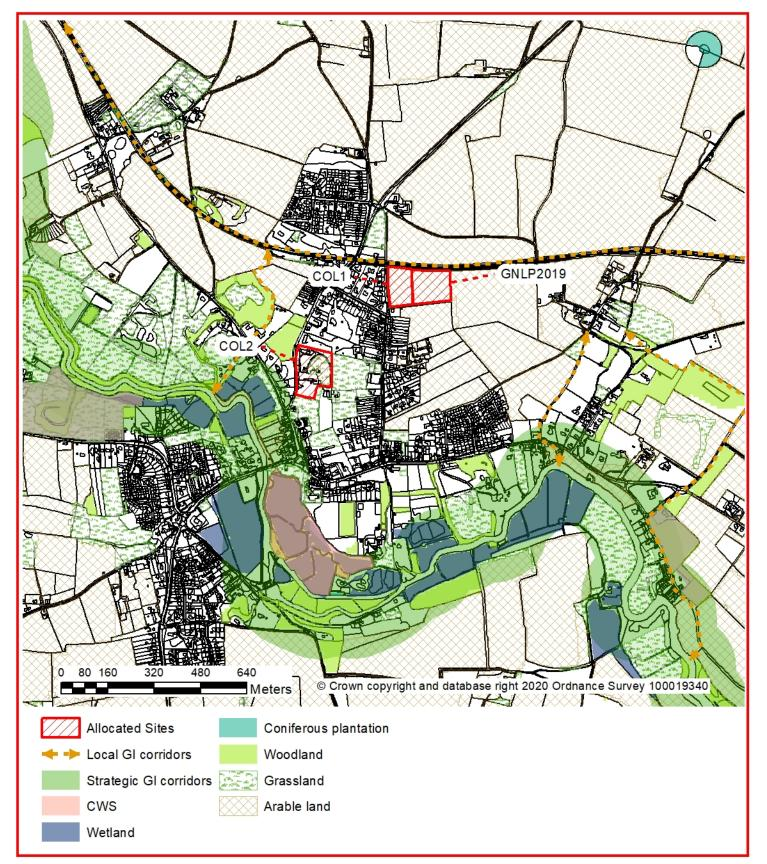




Coltishall Biodiversity

Site Reference: GNLP2019 COL1 COL2 Location: See attached information sheet Allocation: See attached information sheet Area: See attached information sheet Date created: 25/01/21

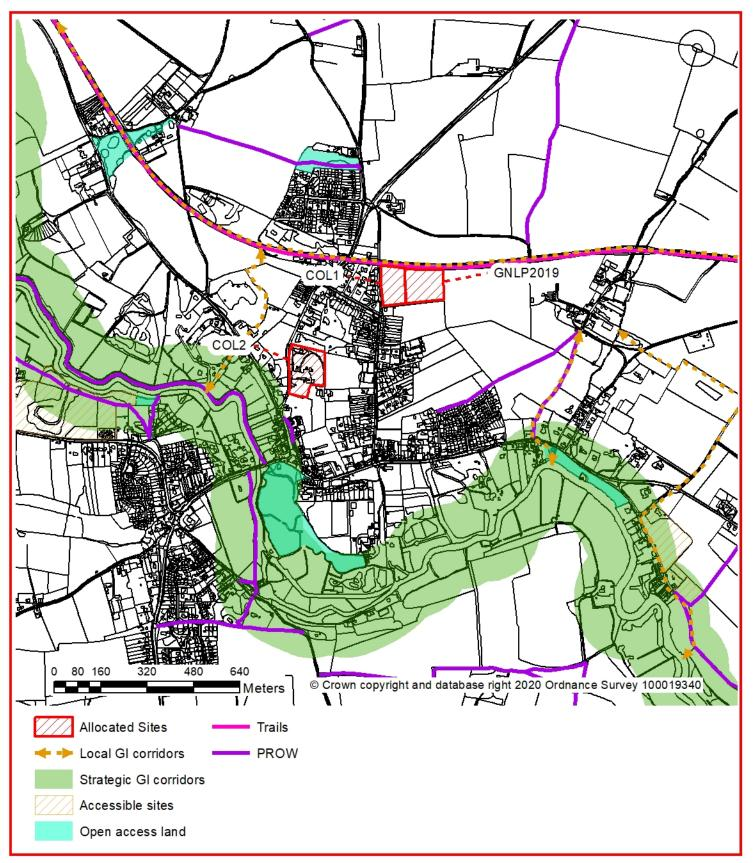




Coltishall Green Infrastructure

Site Reference: GNLP2019 COL1 COL2 Location: See attached information sheet Allocation: See attached information sheet Area: See attached information sheet Date created: 25/01/21

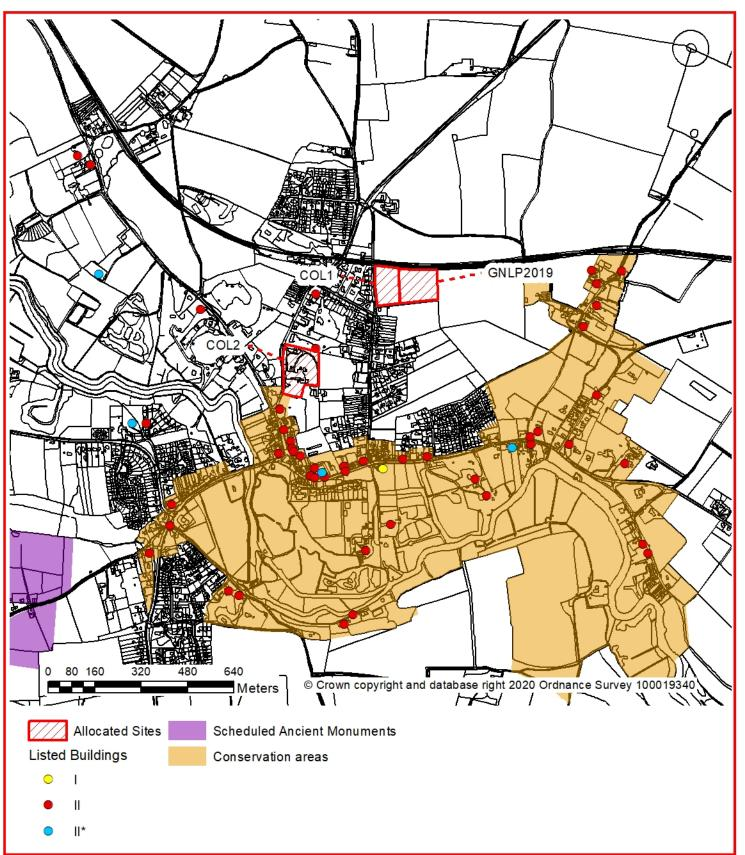




Coltishall Historic Environment

Site Reference: GNLP2019 COL1 COL2 Location: See attached information sheet Allocation: See attached information sheet Area: See attached information sheet Date created: 25/01/21

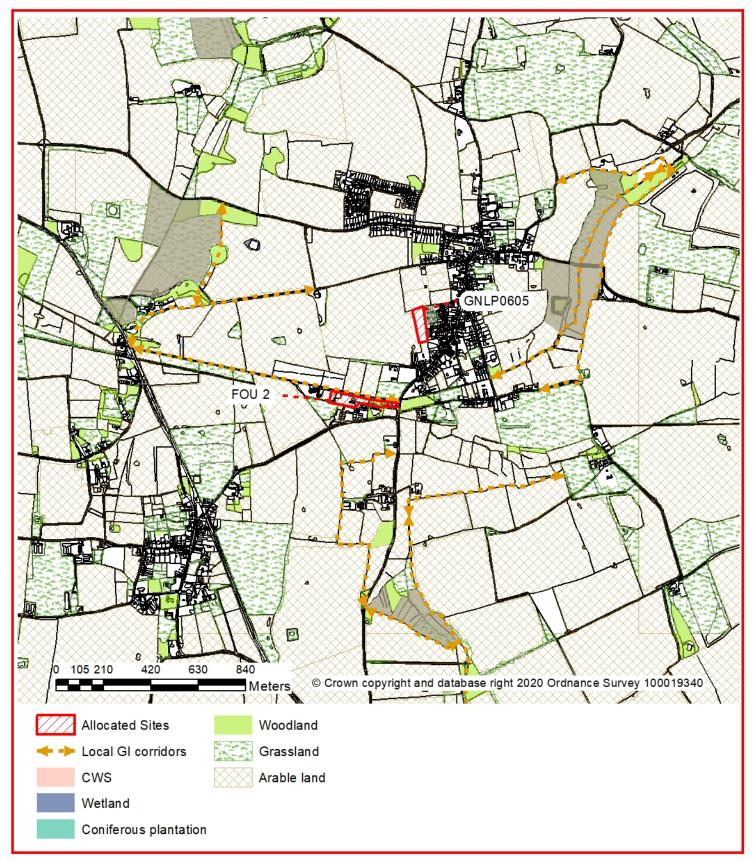




Foulsham and Themelthorpe Biodiversity

Site Reference: GNLP0605 FOU2 Location: Land west of Foundry Close, land at Old Railway Yard Station Road Foulsham Allocation: 15 dwellings, employment use (Class E(g), B2, B8) Area: 0.67 Ha, 1.1 Ha Date created: 25/01/21

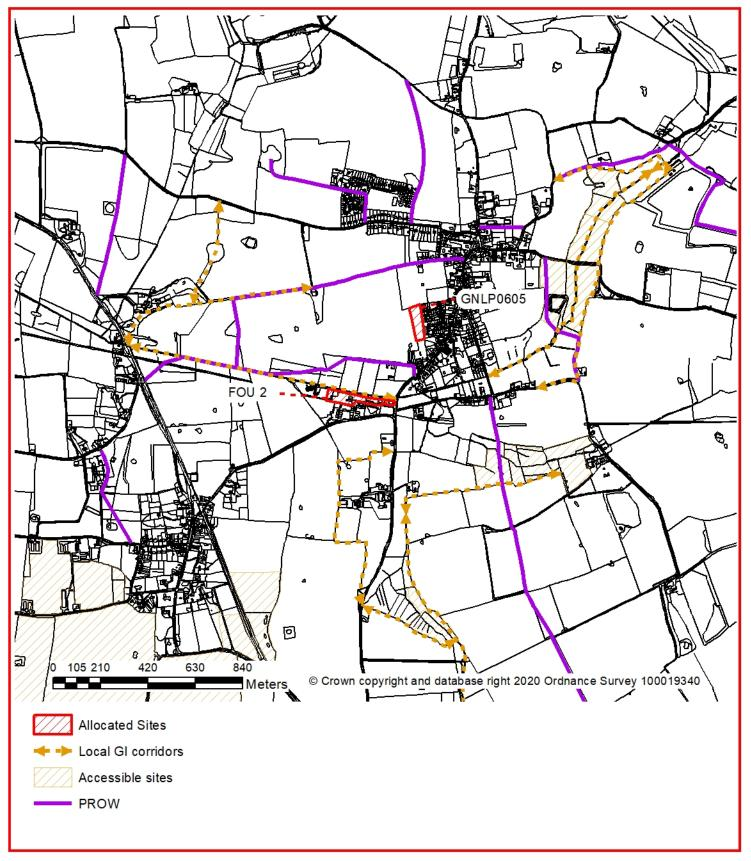




Foulsham and Themelthorpe Green Infrastructure

Site Reference: GNLP0605 FOU2 Location: Land west of Foundry Close, land at Old Railway Yard Station Road Foulsham Allocation: 15 dwellings, employment use (Class E(g), B2, B8) Area: 0.67 Ha, 1.1 Ha Date created: 25/01/21

N 1:16,775 at A4



Foulsham and Themelthorpe **Historic Environment**

Site Reference: GNLP0605 FOU2 Location: Land west of Foundry Close, land at Old Railway Yard Station Road Foulsham Allocation: 15 dwellings, employment use (Class E(g), B2, B8) Area: 0.67 Ha, 1.1 Ha Date created: 25/01/21

1:16,775 at A4 ß

