Greater Norwich Local Plan Policies Map South Norfolk

Greater Norwich Local Plan Policies Map

Due to the size of the Greater Norwich Local Plan area the policies map is split into three separate booklets:

- Broadland
- Norwich
- South Norfolk

Plans to be superseded by the Greater Norwich Local Plan:

- The Joint Core Strategy for Broadland, Norwich and South Norfolk (2011 and subsequently readopted 2014)
- Broadland Site Allocations Development Plan Document (2016)
- Norwich Site Allocations and Site-Specific Policies Local Plan Document (2014)
- South Norfolk Local Plan Site Specific Allocations and Policies Document (2015)

Plans to be carried forward and used in conjunction with the Greater Norwich Local Plan:

- Old Catton, Sprowston, Rackheath & Thorpe St Andrew Growth Triangle Area Action Plan (2016)
- Long Stratton Area Action Plan (2016)
- Wymondham Area Action Plan (2015)
- Broadland Development Management Policies Document (2015)
- Norwich Development Management Policies Document (2015)
- South Norfolk Development Management Policies Document (2015)

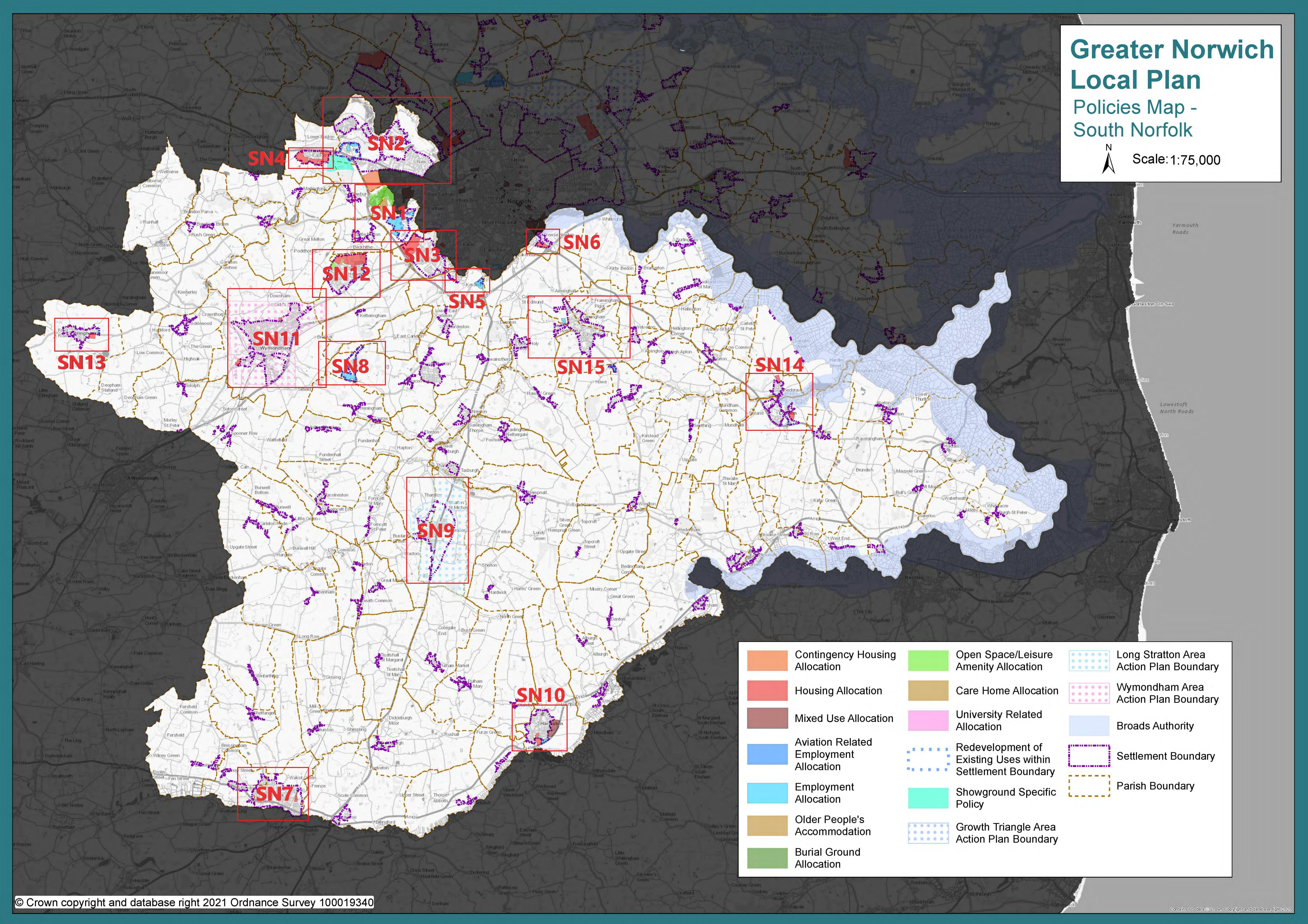
GNLP allocations that amend parts of Area Action Plans (AAPs):

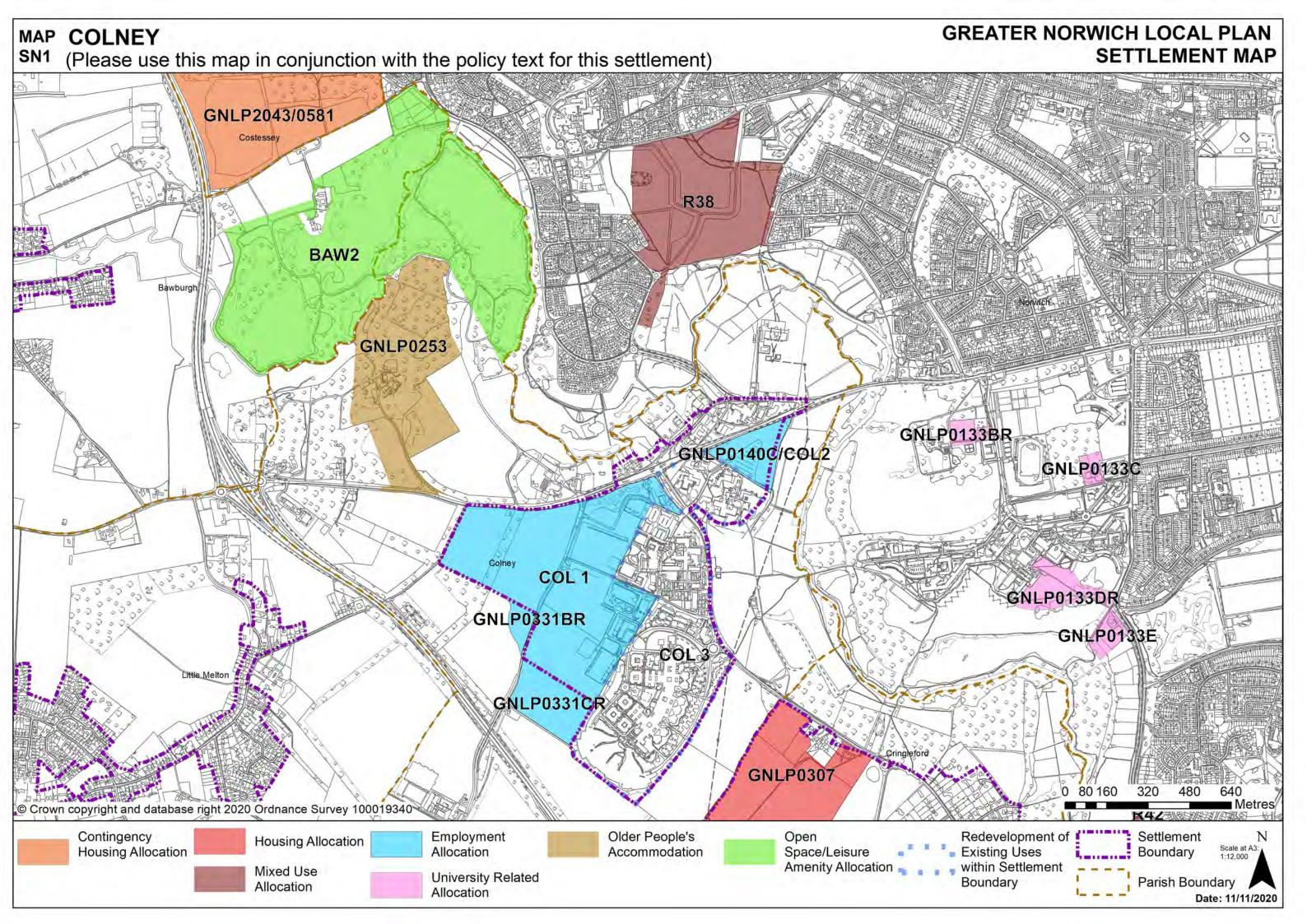
GNLP Reference in Sites Document	Site name	Explanation	
GNLP0172	Land to the west of Green Lane West Rackheath	This housing site was not allocated within the Growth Triangle AAP.	
GNLP0351	Land at Heathwood Gospel Hall, Rackheath	A small part of a Strategic employment site in the Growth Triangle AAP is allocated for housing development through the GNLP.	
GNLP0132	Land off Blue Board Lane/Salhouse Road, White House Farm, Sprowston	This strategic scale site was not previously allocated through the Growth Triangle AAP.	
GNLP0354R	Land at Johnsons Farm, Wymondham	Additional housing sites in Wymondham which were not	
GNLP3013	Land north of Tuttles Lane, Wymondham	allocated in the AAP.	

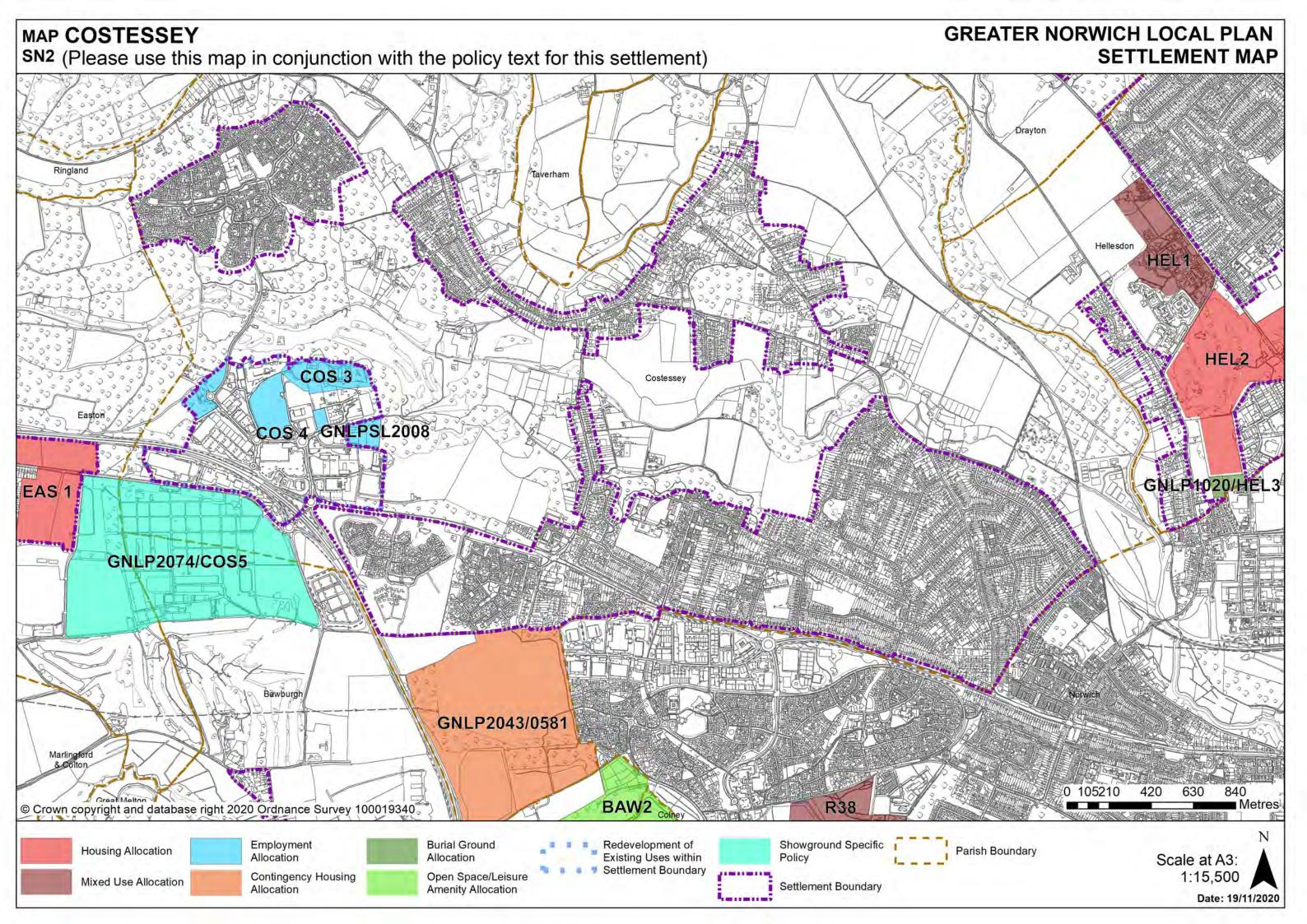
Neighbourhood plans to be used in conjunction with the Greater Norwich Local Plan:

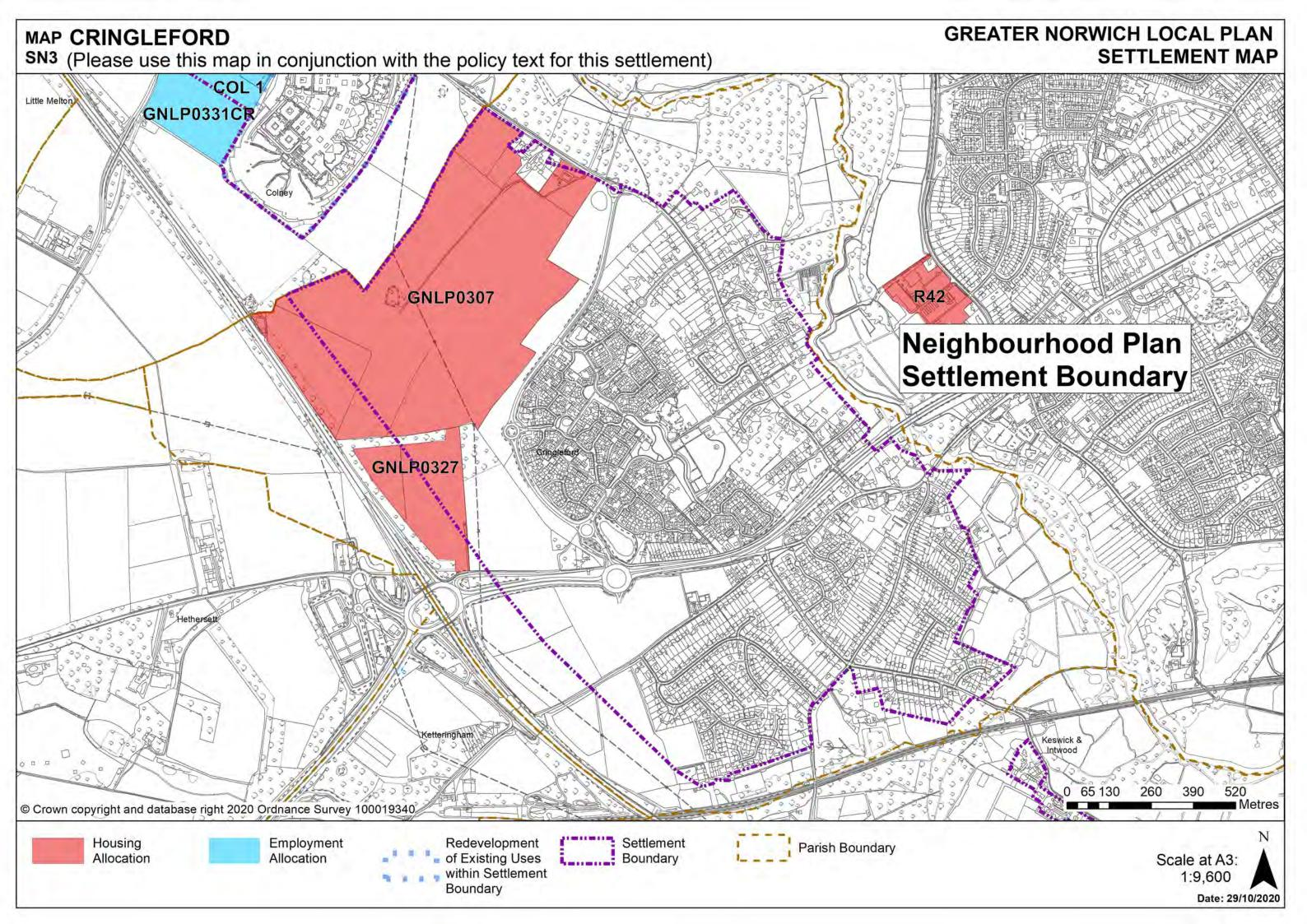
Parish	Authority	Date Made	End Date
Acle	BDC	February 2015	2026
Aylsham	BDC	July 2019	2038
Blofield	BDC	July 2016	2036
Brundall	BDC	May 2016	2026
Drayton	BDC	July 2016	2026
Gt & Lt Plumstead	BDC	July 2015	2034
Hellesdon	BDC	December 2017	2026
Horsford	BDC	July 2018	2038
Old Catton	BDC	July 2016	2035
Rackheath	BDC	July 2017	2037
Salhouse	BDC	July 2017	2026
Sprowston	BDC	May 2014	2026
Strumpshaw	BDC	July 2014	2026
Wroxham	BDC	March 2019	2039
Cringleford	SNC	January 2014	2026
Easton	SNC	December 2017	2042
Mulbarton	SNC	February 2016	2030

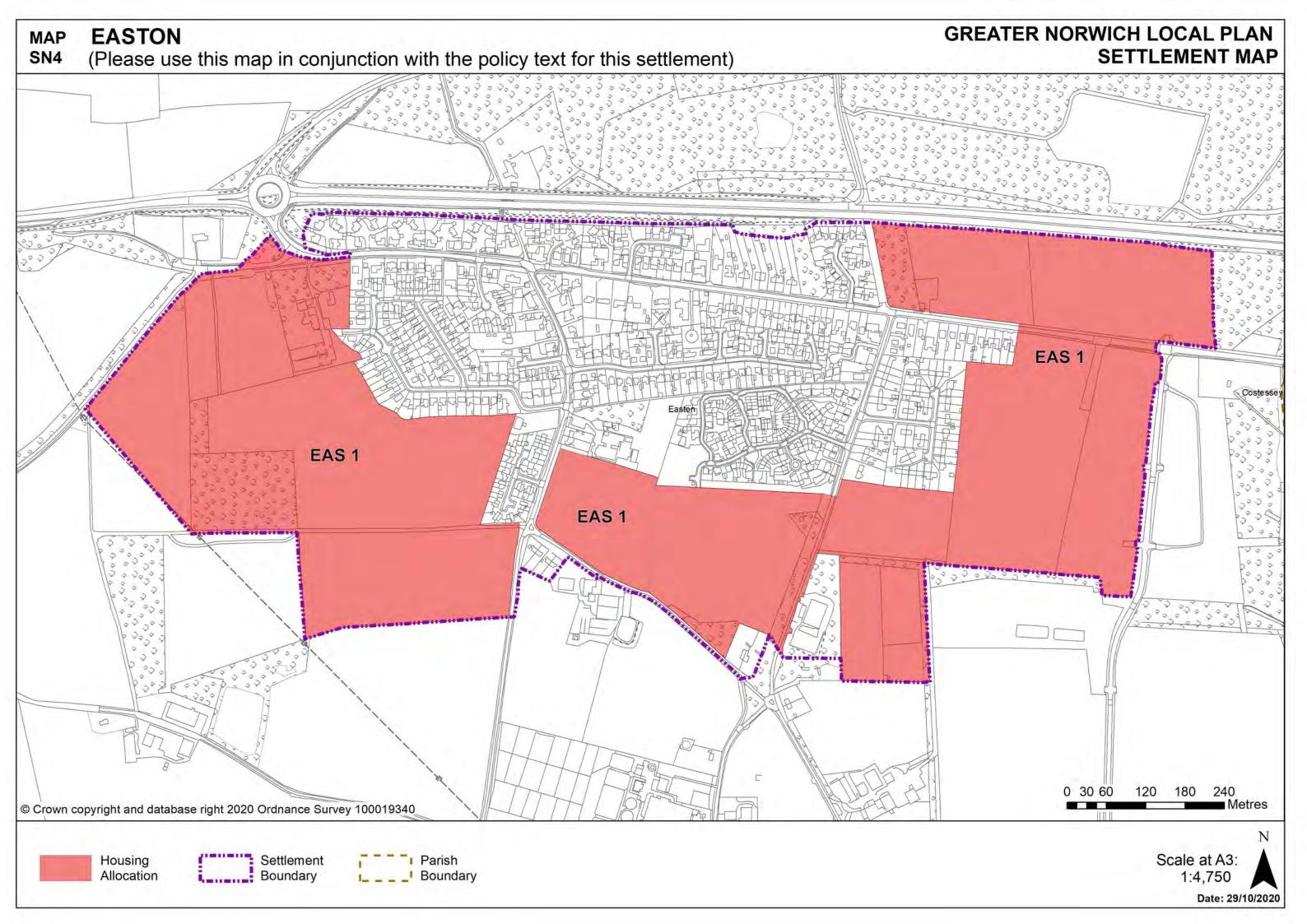
In addition, there are 7 qualifying bodies in Broadland which have designated their neighbourhood area and 11 in South Norfolk. This means they have committed to developing a neighbourhood plan. There is also one neighbourhood area designated within Norwich. Of the places preparing neighbourhood plans, two in Broadland have been approved by the local authority to proceed to a referendum. These are in Spixworth and Taverham scheduled for May 2021. However, these plans do currently have significant weight in the planning process. At least two further Neighbourhood Plans are well-advanced, those in Long Stratton and Poringland. Subject to their being approved following an examination and referendum, it is anticipated these could be made by mid-2021.

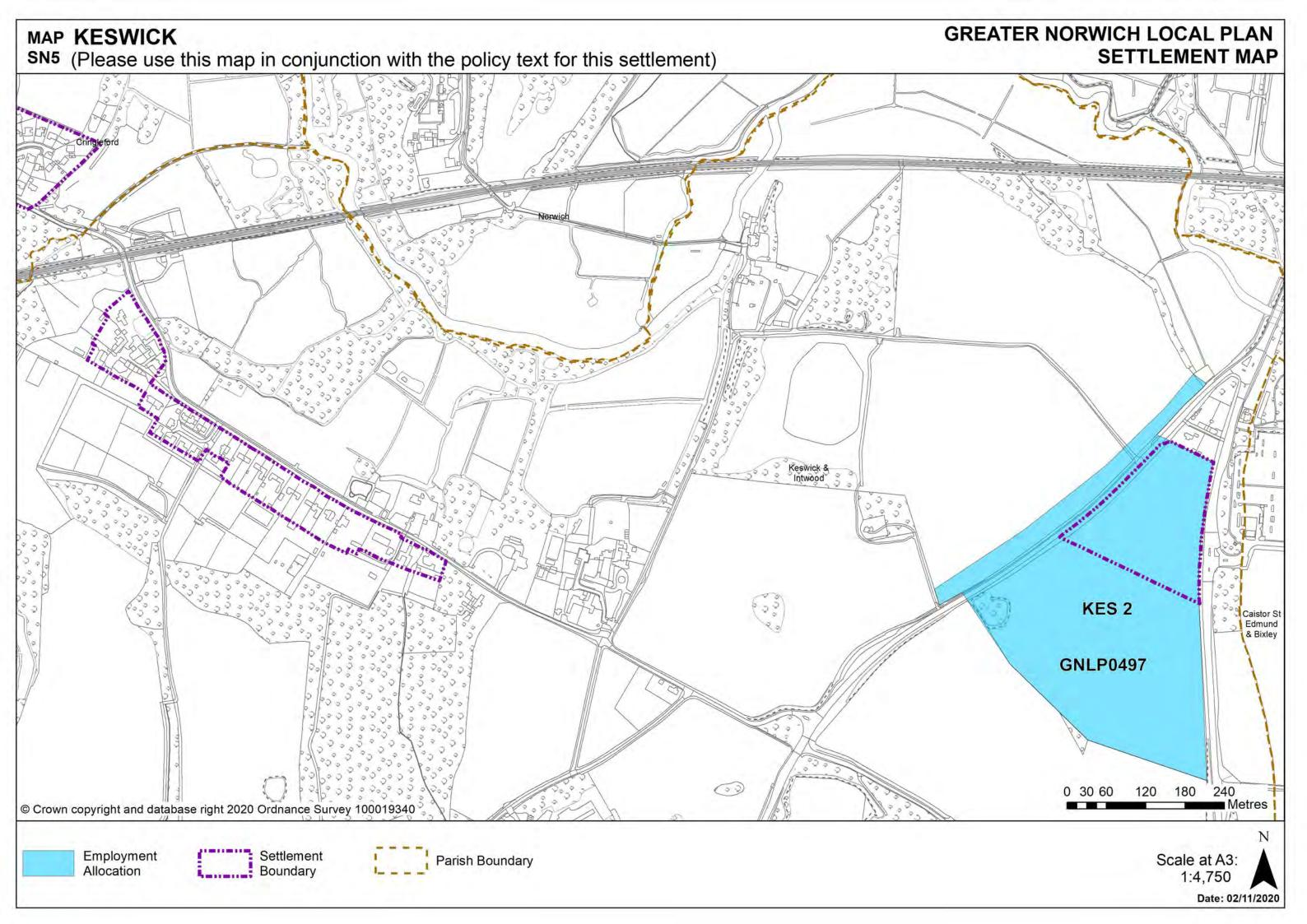


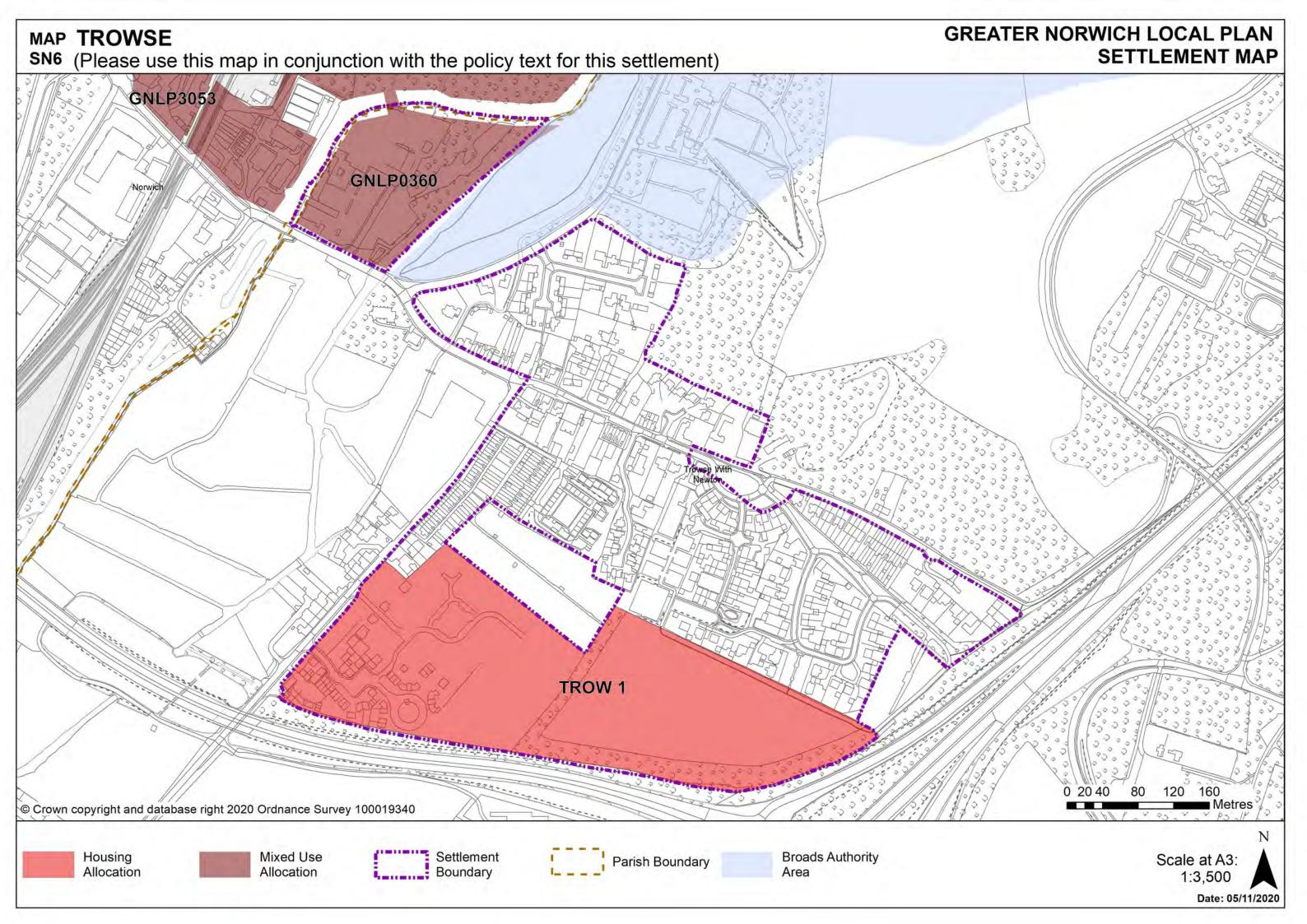


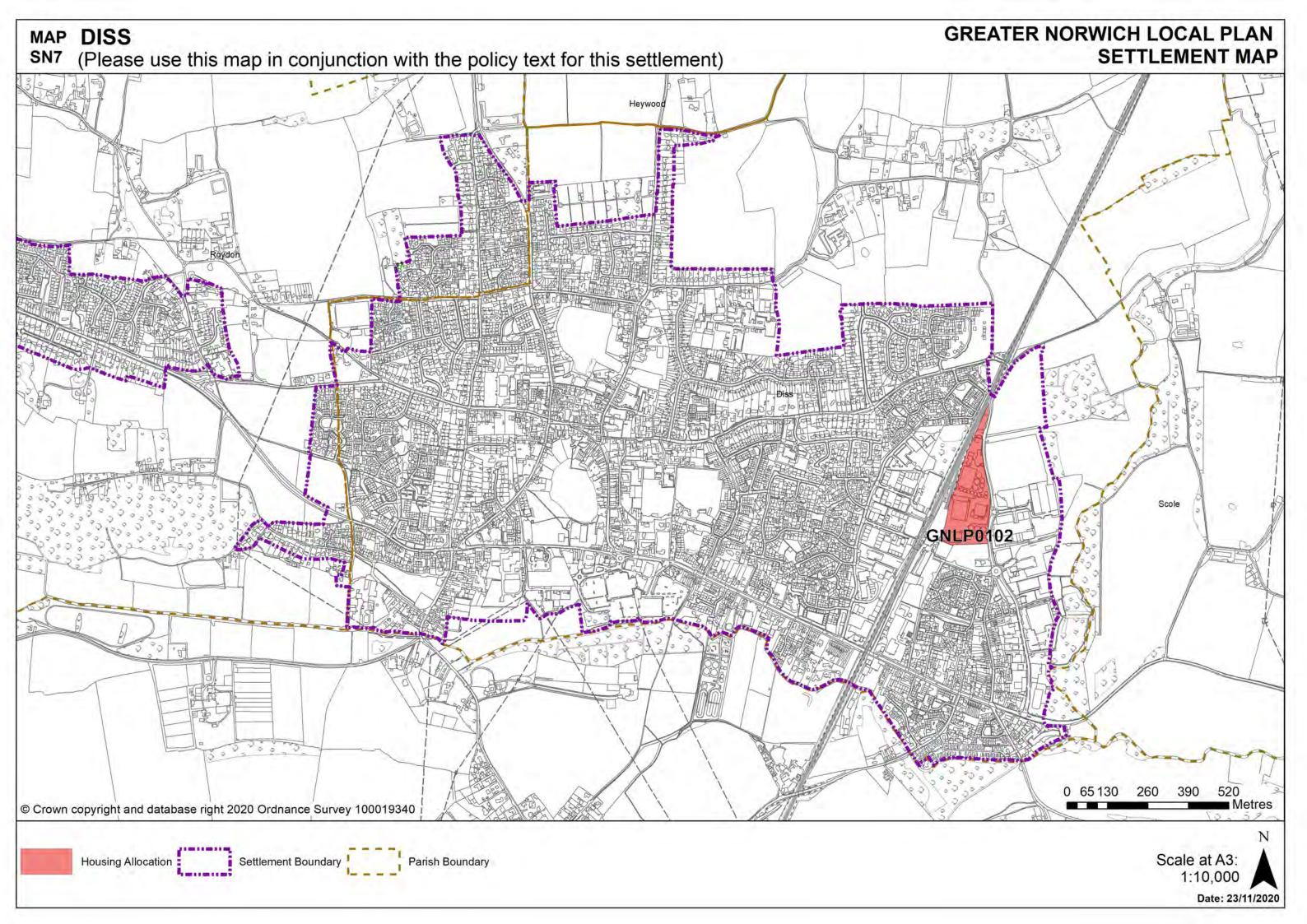


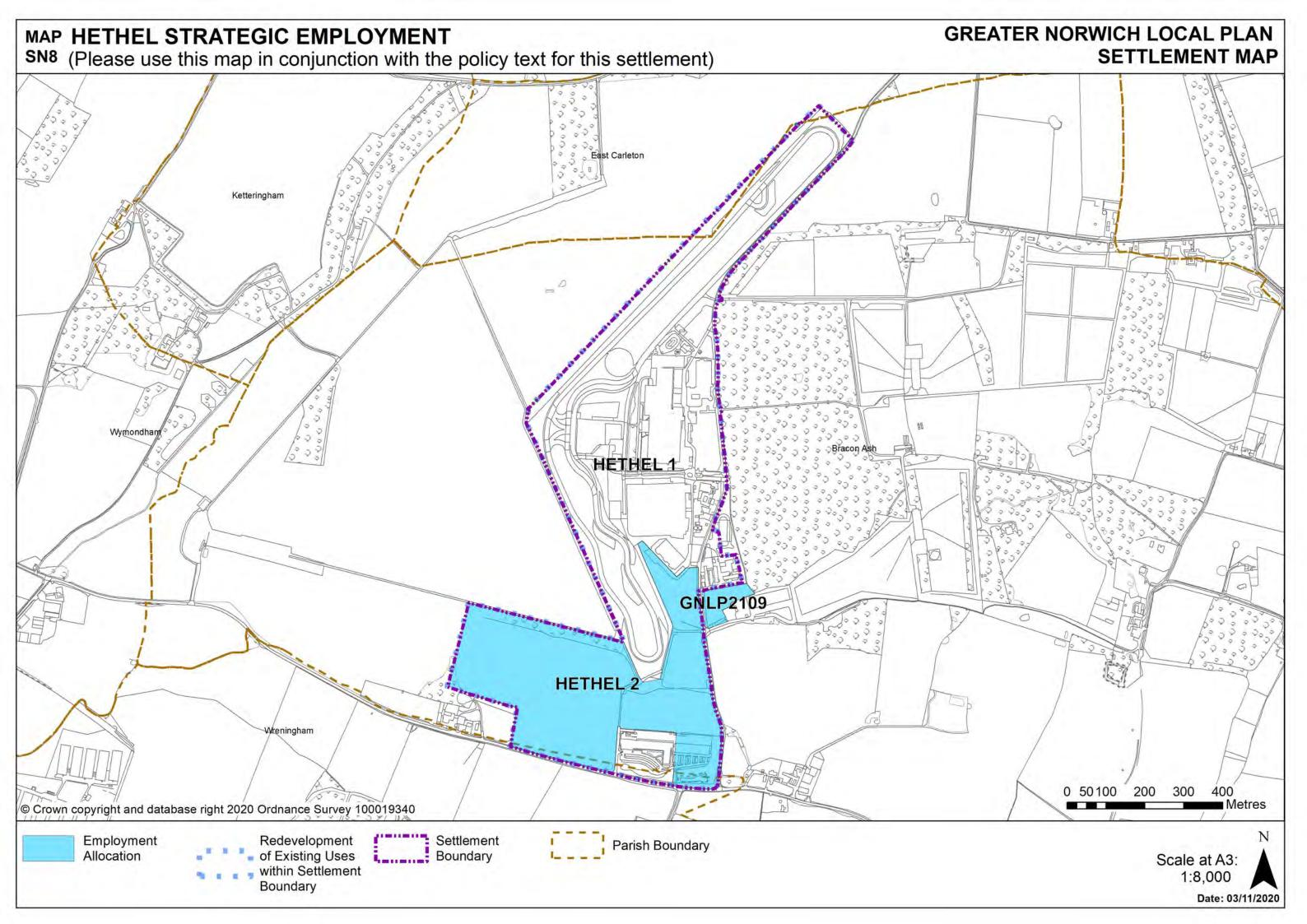


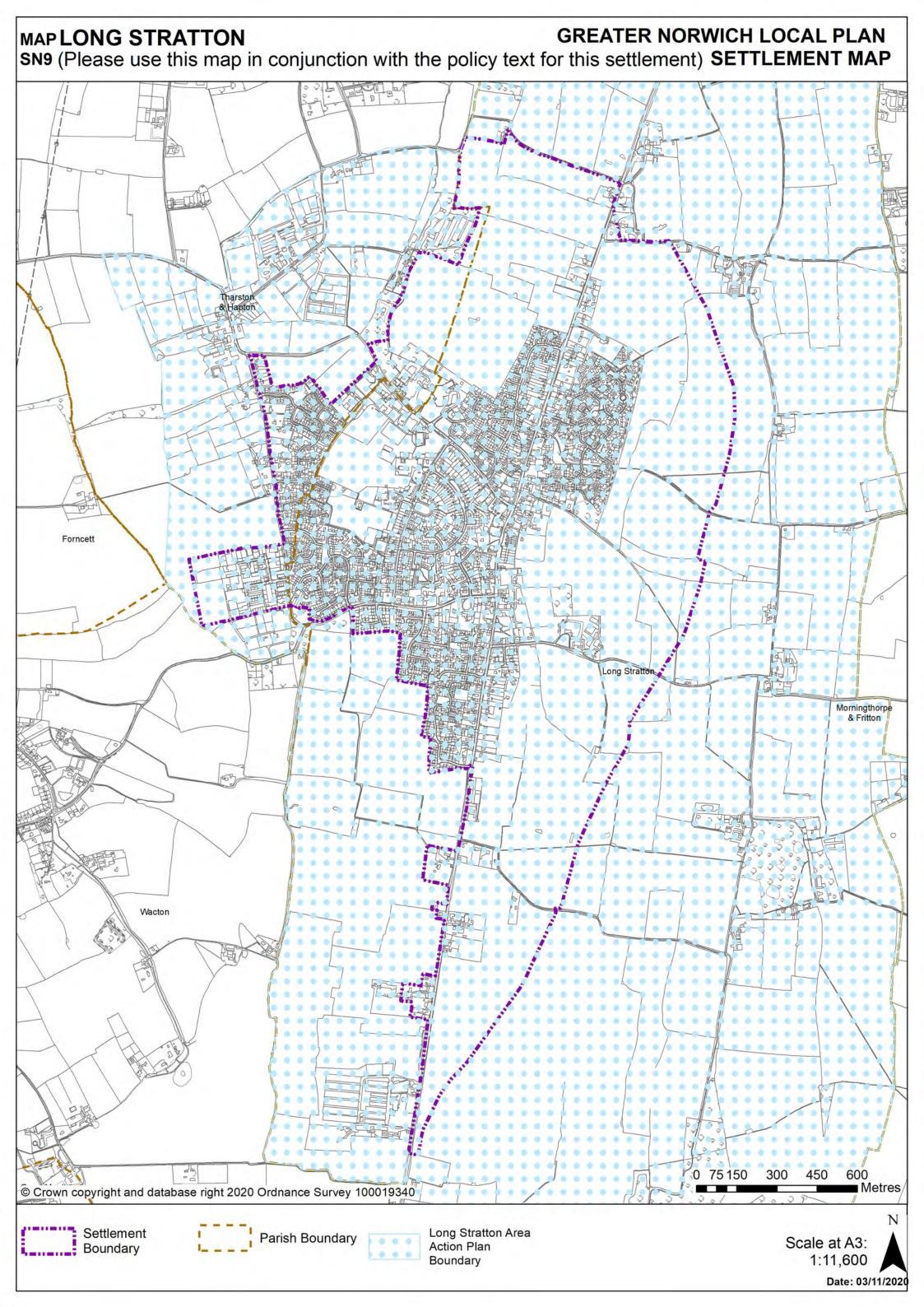


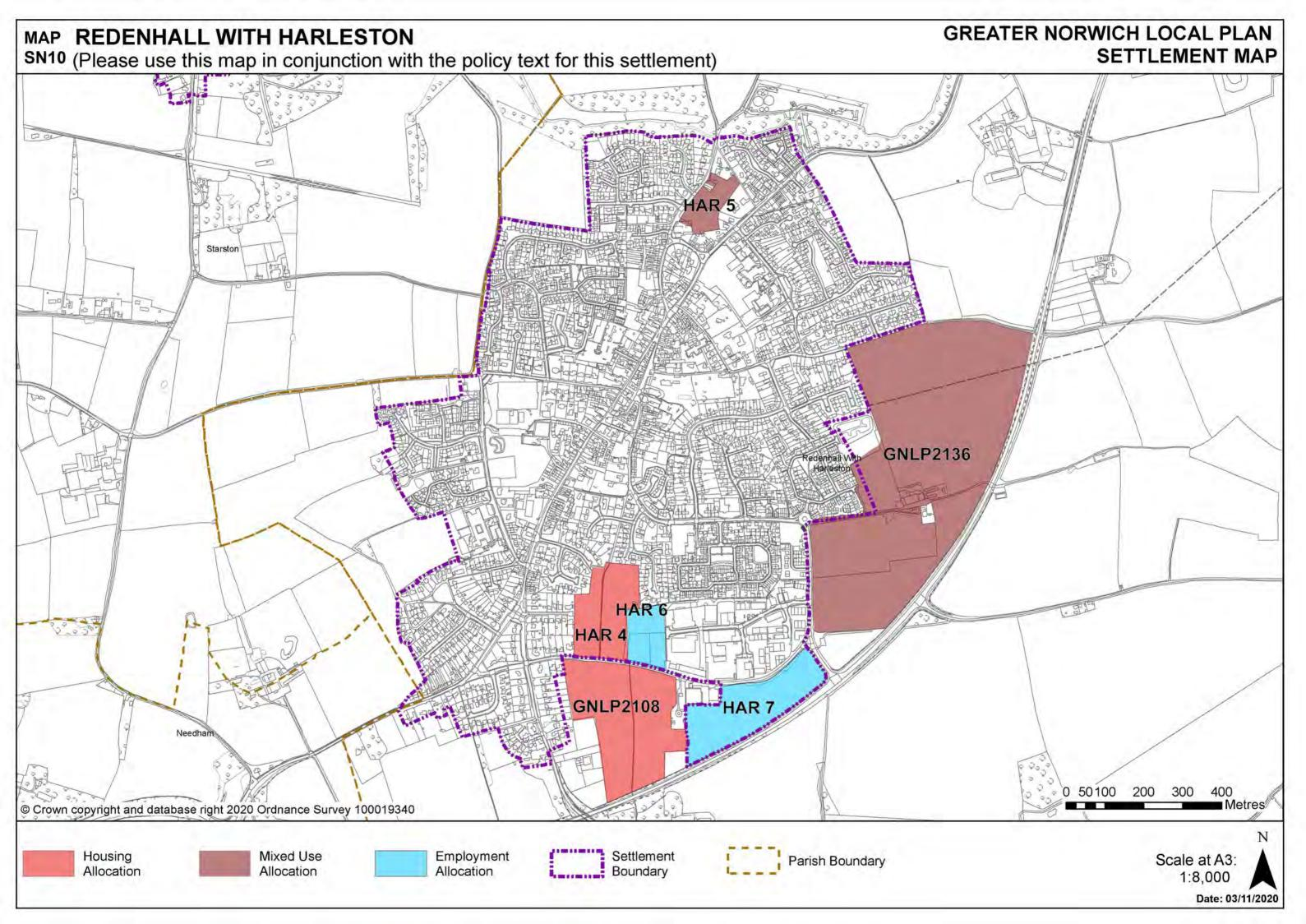


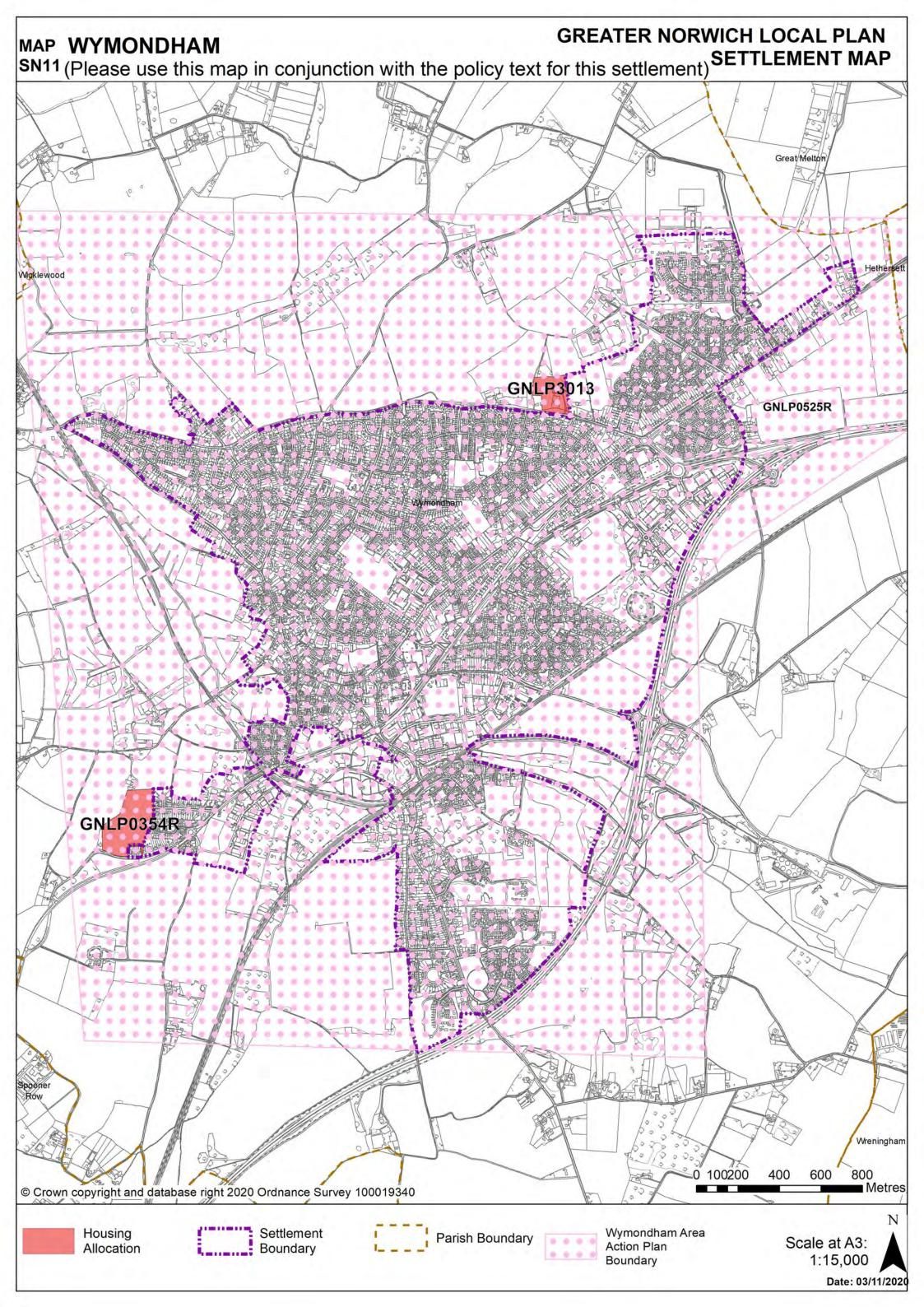


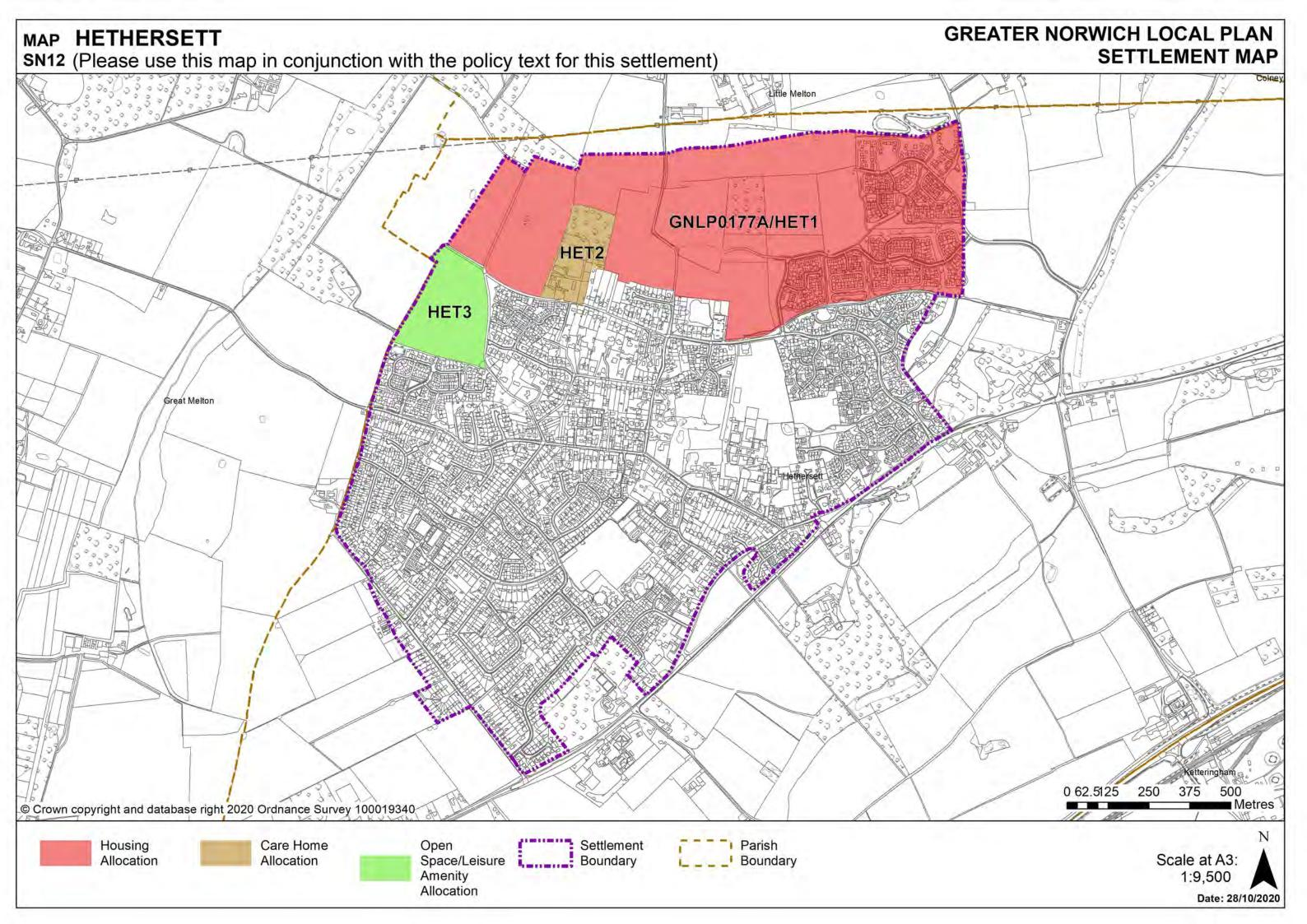


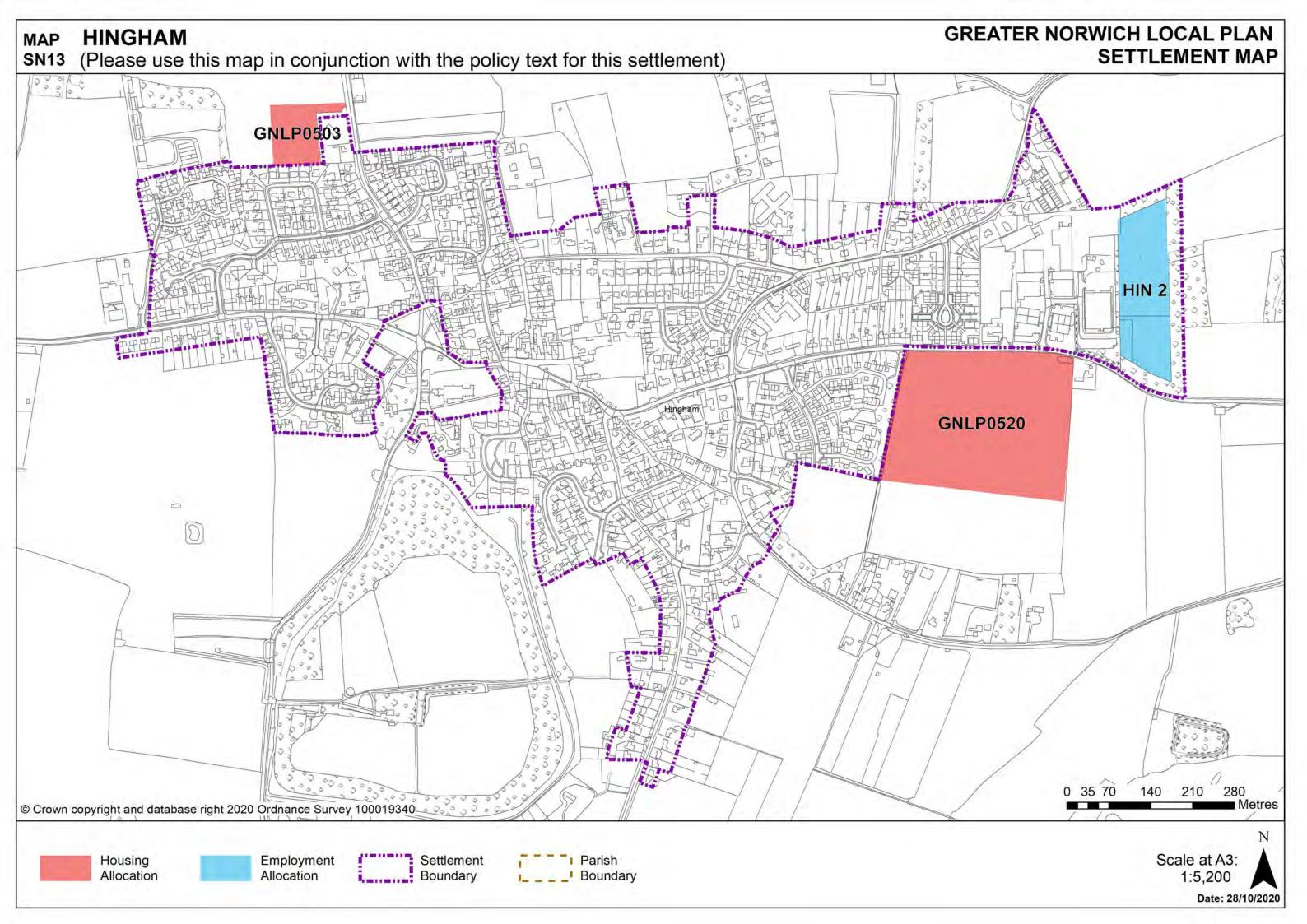


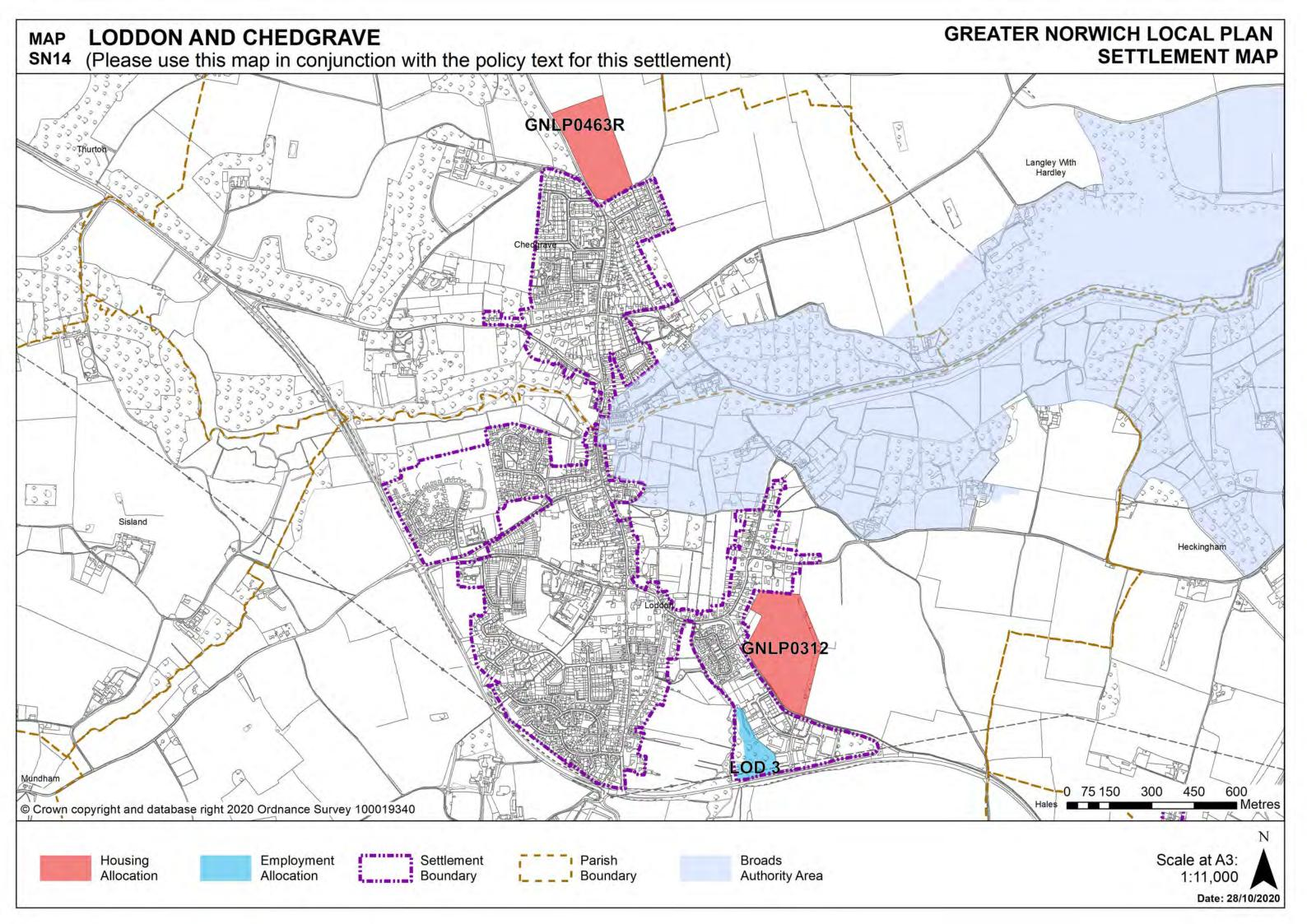


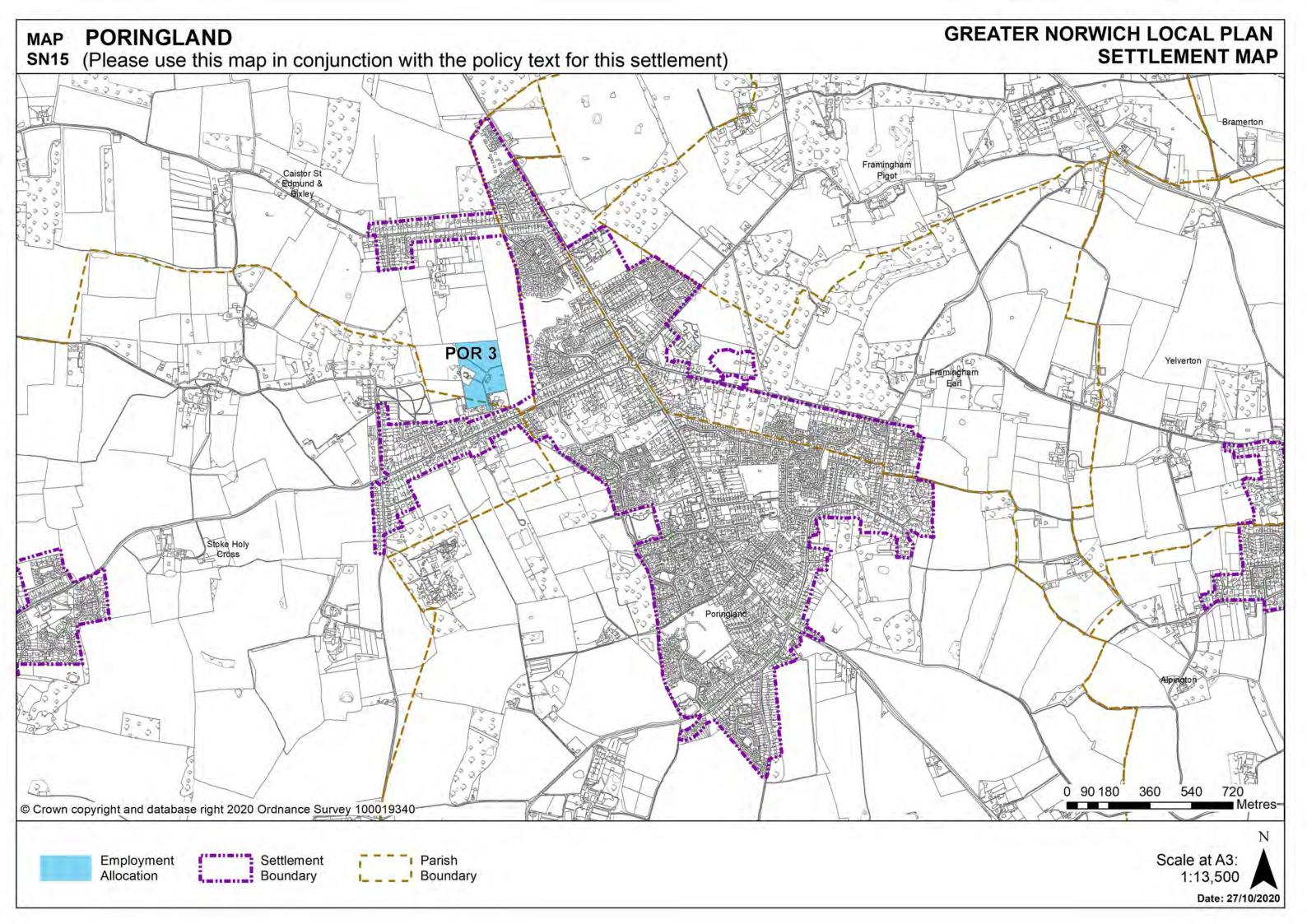


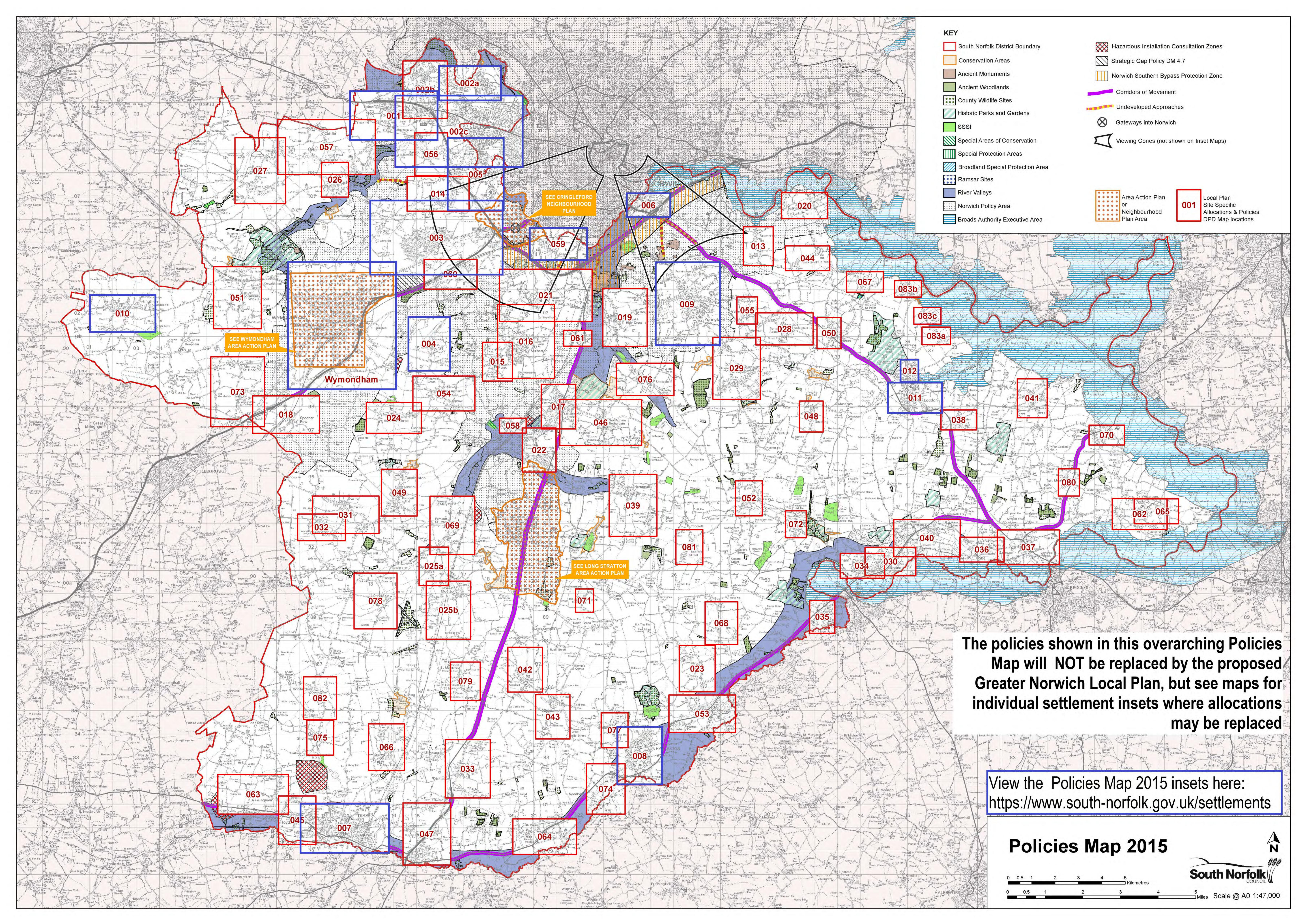












Long Stratton Area Action Plan, Policies Map THARSTON AND HAPTON CP SOUTH The allocations and policies shown in this Policies Map will NOT be replaced by the proposed Greater Norwich Local Plan LNGS1 **KEY** Boundary of the Long Stratton Area Action Plan TRATTONCP LNGS1 **Development Boundary** Bypass Corridor Hempnall Crossroads Long Stratton TC 3 Bypass Northern Connection LNGS2 Bypass Hall Lane Junction Bypass Southern Connection Mixed Use Site Allocation **Employment Allocation** Post 2008 Permitted Housing Sites County Wildlife Site Conservation Area VACTON CP Town Centre - see town centre map Town Centre Boundary Primary Shopping Area 800 Metres Date: May 2016 Scale at A3: 1:18,000 South Norfolk

