COLNEY (Strategic Employment Area)

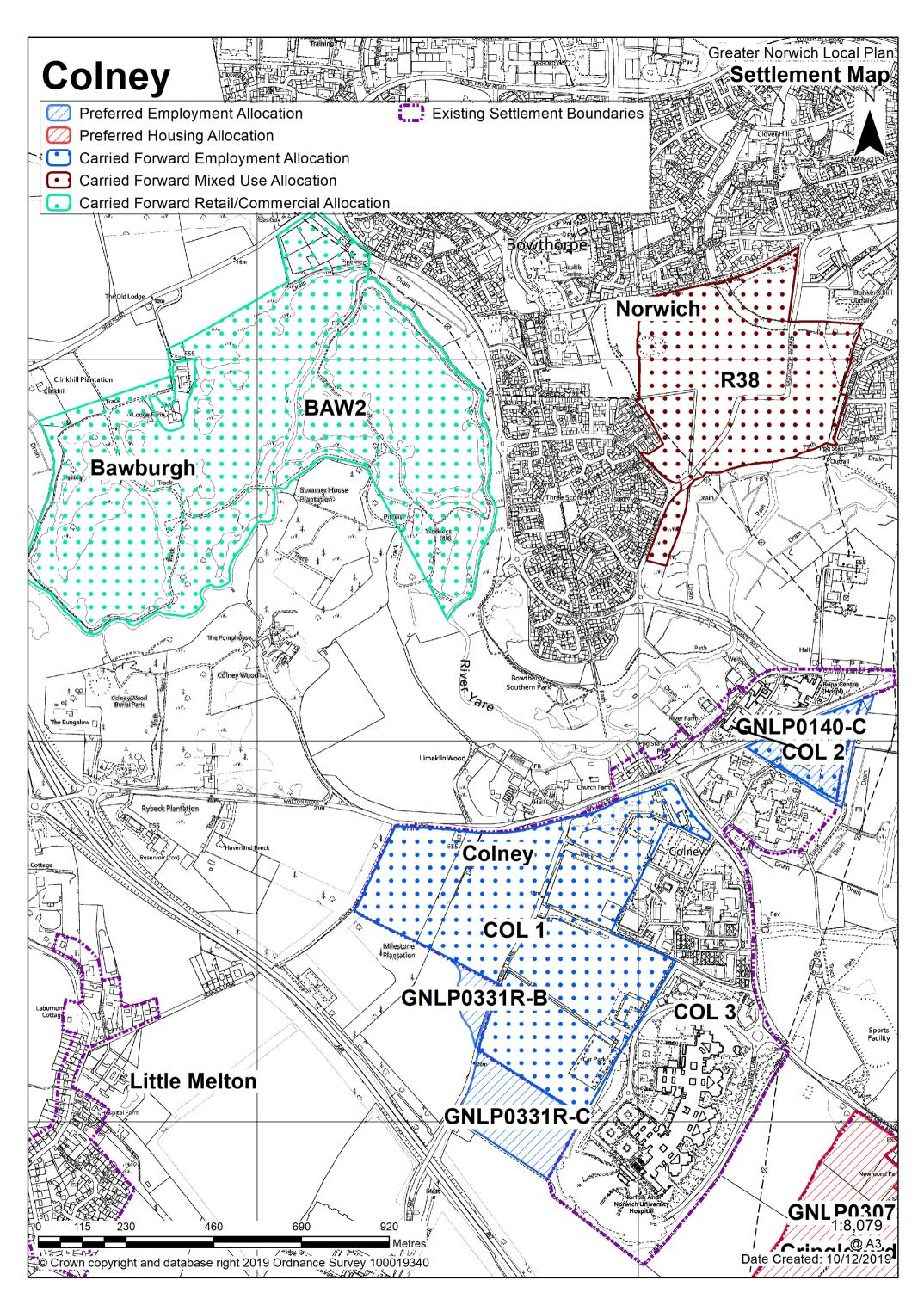
Colney is a small village, but the parish is a strategic employment location in the urban fringe, including parts of the Norwich Research Park (NRP), the Norfolk & Norwich University Hospital (NNUH) and Spire hospital. Colney is situated on the B1108 close to the A47. The River Yare forms the parish boundary with Norwich City, therefore some areas are prone to fluvial and surface water flood issues and ecological sensitivity. The parish is also partially covered by landscape policies protecting the setting of the A47 Norwich Southern Bypass and the river valley landscape, as well as being a gateway to the city.

The strategic objective is to reinforce the continued growth of the NRP. Whilst the allocations cover land adjacent to the existing NRP institutes and the NNUH, the 'wider NRP' makes refere to the relationship with the adjoining University of East Anglia campus.

The policies limit uses primarily to Use Class B1(b) i.e. research and development, studios, laboratories and high tech, plus hospital related development. Ancillary and complementary uses will also be acceptable, so long as they are supportive of and essential to the core functions of the NRP and remain ancillary. Potential uses include: recuperative and respite care; education and training facilities; conference facilities for knowledge transfer; short stay accommodation; cafes/restaurants; and supporting business infrastructure e.g. legal and banking services. General offices, manufacturing, storage, distribution and other uses not connected with research and development will not be acceptable.

Colney is part of the catchment for Little Melton Primary School, but it is geographically separated from Little Melton by the A47, and consequently housing potential is likely to be limited. There are no sites identified as preferred options for residential development in Colney. There are no carried forward allocations but a total of 4 additional dwellings with planning permission on small sites. This gives a total deliverable housing commitment for Colney of 4 homes between 2018 – 2038.

All new and carried forward allocations are expected to address standard requirements associated with development. These vary from place to place, but are likely to include mitigations for flood risk (as well as SUDs), highways improvements, safeguarding of minerals resources, land remediation, measures to protect the environment, biodiversity, and landscape intrusion.



New allocations are proposed:

South of Norwich Research Park extension, GNLP0331R-B, 1.26 ha, for a B1(b) Science Park development, hospital expansion and other proposals ancillary and complementary to these main uses.

Planning applications will be considered positively for the above uses subject to meeting the criteria set out in Policy COL1.

<u>Notes</u>

GNLP0331R-B: This site is preferred for allocation to allow additional capacity up to 2038 for the continued growth of the allocated science park and hospital expansion proposals in the South Norfolk Local Plan (allocation reference COL 1).

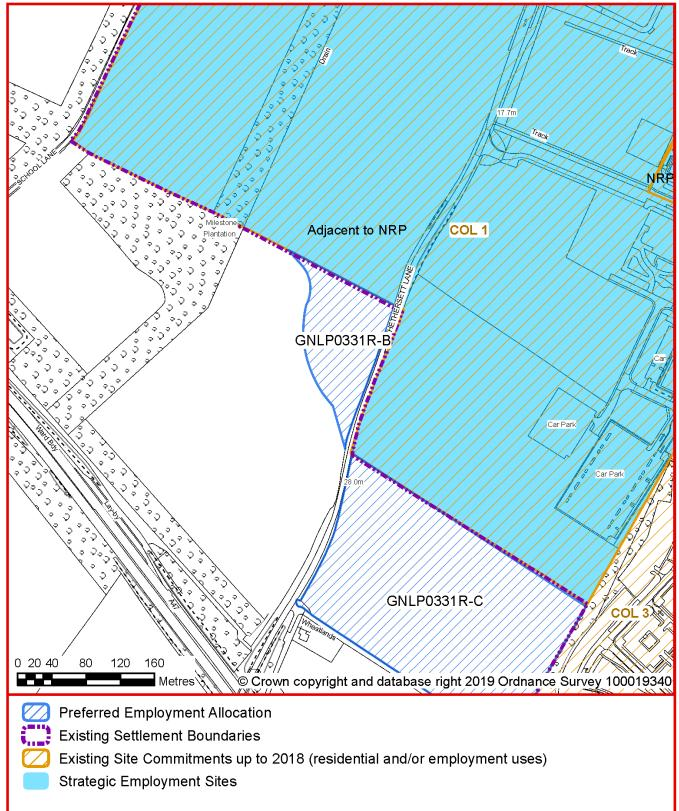
Greater Norwich Local Plan Preferred Site

COLNEY

Site Reference Location Allocation Area GNLP0331R-B South of NRP extension Employment 1.26 ha



Date Created: 24/10/2019



South of Norwich Research Park extension, GNLP0331R-C, 5.59 ha, for B1(b) Science Park development, hospital expansion and other proposals ancillary and complementary to these main uses.

Planning applications will be considered positively for the above uses subject to meeting the criteria set out in Policy COL1.

<u>Notes</u>

GNLP0331R-C: The site is preferred allowing capacity up to 2038 for continued growth of the allocated science park and hospital expansion in South Norfolk Site Allocations DPD 2015, reference COL1.

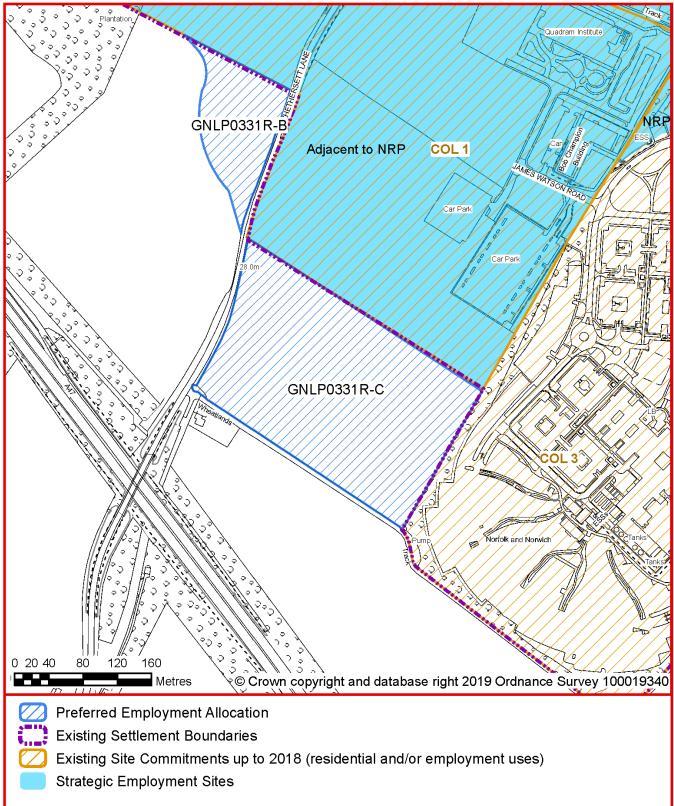
Greater Norwich Local Plan Preferred Site

COLNEY

Site Reference Location Allocation Area GNLP0331R-C South of NRP extension Employment 5.59 ha



Date Created: 24/10/2019



Existing allocations to be carried forward:

POLICY COL 1 Land adjacent to Norwich Research Park (NRP), Colney (approx. 39.4 ha) is allocated principally for a B1(b) Science Park development, hospital expansion and other proposals ancillary and complementary to these main uses.

The development will be expected to address the following specific matters:

Uses

 Acceptable uses will be research and development use under Class B1(b) 'research and development' of the Town and Country Planning (Use Classes) Order 1987 (as amended) plus hospital and hospital related uses. Other uses clearly ancillary to the main functions of the Norwich Research Park (NRP) and/or complementary to the main anchor institutions will also be acceptable.

Master plan/infrastructure plan

- Provision of a masterplan (having regard to the masterplan associated with planning permission 2012/1880, as appropriate), that includes: phasing in relation to the delivery of infrastructure and integration with existing uses; provision of high-quality buildings and spaces; and a landscape strategy and green infrastructure plan.
- The masterplan should be supported by a utilities/infrastructure plan which will include the necessary transport improvements detailed below.
- Proposals for smaller sites within the overall allocation should accord with the principals of any agreed masterplan and infrastructure plan.

Transport

Measures which address the impacts of the proposed development, including where appropriate:

- Improvements to the B1108 Watton Road junctions which accesses the NRP.
- Improvements to the capacity at the B1108/A47 junction, to ensure that it does not become a constraint to development.
- Maintaining and enhancing safe and convenient access to the Norfolk and Norwich University Hospital.
- Public transport access and provision, to encourage significant modal shift to/from and within the wider NRP, including measures identified through the Transport for Norwich programme.
- Safe and convenient pedestrian and cycle links within the wider NRP and to/from significant areas of housing (specifically at Cringleford, Hethersett and Threescore/Bowthorpe), including completion of the Hethersett to NRP cycleway.
- Parking ratios of approximately 1 space per 60m² of floor area (excluding plant).

• The developer should ensure that sufficient land is made available to deliver the required infrastructure.

Design and Landscape

- Landmark design quality, including a safe and attractive public realm, creating an integrated approach to existing and new development at the NRP.
- Exemplar sustainable development, achieving at least BREEAM 'very good' standard for new construction.
- Development contributes positively to green infrastructure and the landscape setting including retention of the existing shelter belts, hedgerows and significant trees and linking of features to the wider landscape.
- Development density to reflect the transport constraints of the locality and the aspirations for design quality and landscaping.

Constraints

- Site specific flood risk assessments.
- Layout to take account of water main and sewers crossing the site;
- Historic Environment Record to be consulted to determine any need for archaeological surveys prior to development.
- Norfolk Minerals and Waste Core Strategy Policy CS16 applies, as this site is underlain by safeguarded mineral resources.

<u>Notes</u>

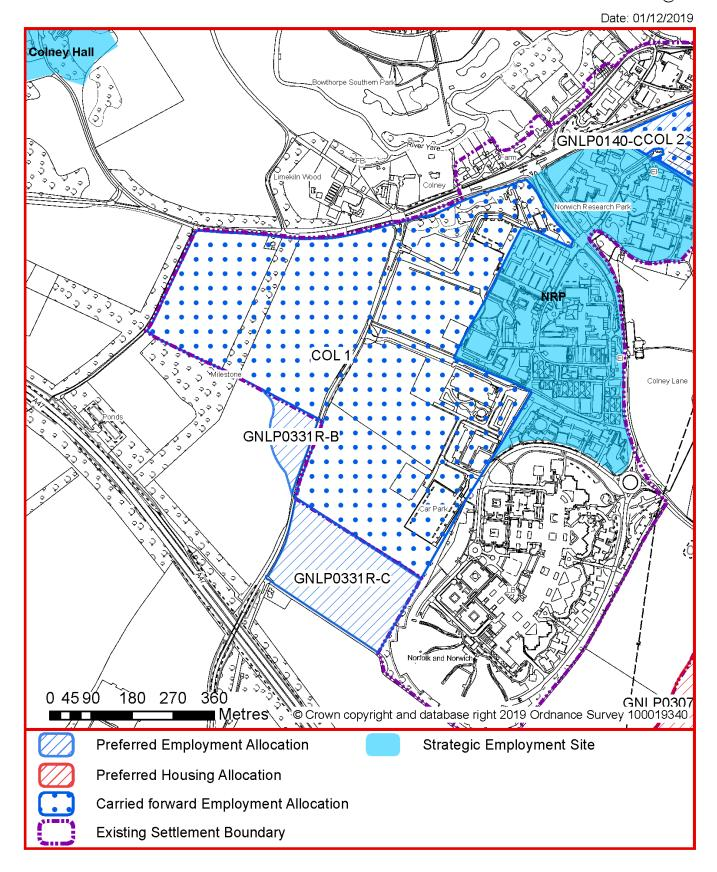
COL 1: The site was allocated in 2015 as part of the current local plan. Science park and hospital related uses remain appropriate, and COL 1 is re-allocated.

COLNEY

Greater Norwich Local Plan Carried Forward Allocation

Site Reference Location Allocation Area COL 1 Land adjacent to Norwich Research Park (NRP) Extension to NRP, principally B1(b) 39.4 ha (Also shown as commitments on other maps)

1:7,500 @ A4



POLICY COL 2 / GNLP0140-C Land rear/east of Institute of Food Research (IFR), Colney (approx. 3.7 ha) is allocated principally for a B1(b) Science Park development, hospital expansion and other proposals ancillary and complementary to these main uses.

Planning applications will be considered positively for the above uses subject to meeting the criteria set out in Policy COL1

<u>Notes</u>

COL 2 (GNLP0140-C): This site is the same as existing allocation COL2 from the South Norfolk Local Plan. COL2 is allocated for science park development, hospital expansion or other development which would complement these uses. Site GNLP0140-C seeks to maintain this allocation for these uses in the new local plan to 2038.

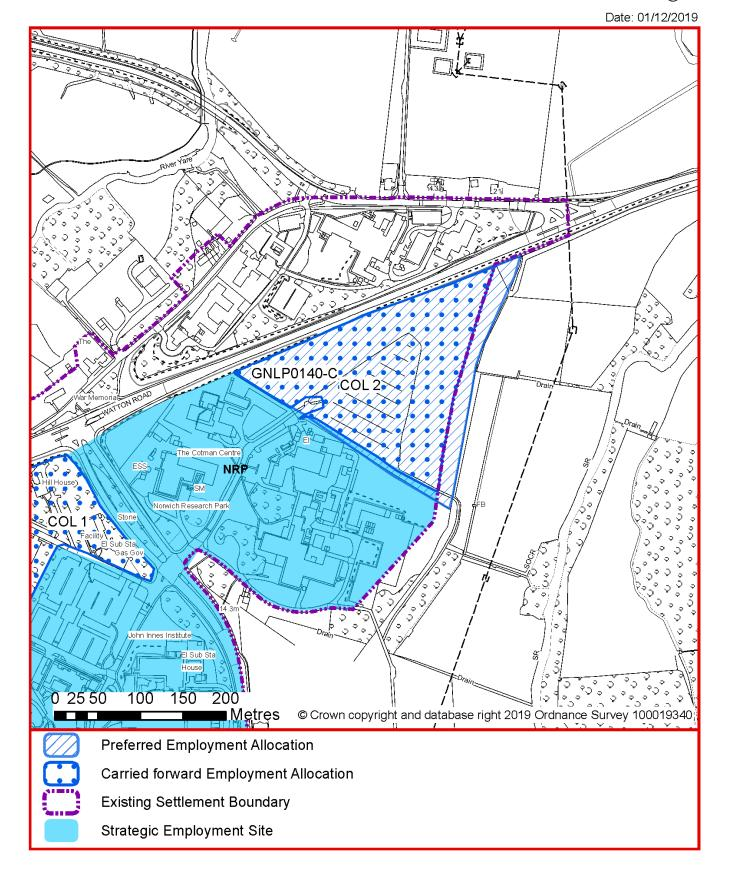
COLNEY

Site Reference Location Allocation Area COL 2 / GNLP0140-C Land rear/east of Institute of Food Research (IFR) Extension to IFR, principally B1(b) 3.7 ha

Greater Norwich Local Plan Carried Forward Allocation

(Also shown as commitments on other maps)

1:**4,000** @ A4



POLICY COL 3 Redevelopment of existing hospital and science park uses within the Colney Development Boundary, Colney

Any proposed redevelopment of sites currently in use for Hospital and Science Park development will be considered positively where it accords with the criteria set out in Policy COL 1, to the extent that is proportionate to the scale and nature of the proposal.

<u>Notes</u>

COL 3: The development boundary of Colney was defined in 2015 as part of the previous local plan and seeks to guide the range of uses permitted. Retention of the development boundary and policy to guide the uses permitted is considered justified. Policy COL 3 protects the science and hospital activities in this location and ensures the range of uses taking place at Norwich Research Park are compatible with each other.

COLNEY

Greater Norwich Local Plan Carried Forward Allocation

(Also shown as commitments Site Reference COL 3 on other maps) Location Norwich Research Park Allocation Redevelopment of existing hospital and science park uses 1:7,500 with the Colney Development Boundary @ A4 44.32 ha

Area

Date: 01/12/2019 GNLP0140-C COL 23 NRP Colney Lane Snorte Elaci COL 3 GNLP0331R-B n 0 GNLP0331R-C GNLP0307 270 0 45 90 18`0 360 © Crown copyright and database right 2019 Ordnance Survey 100019340 Metres **Preferred Employment Allocation** Strategic Employment Site Preferred Housing Allocation Carried forward Employment Allocation **Existing Settlement Boundary**

POLICY BAW 2 Bawburgh and Colney Lakes (approx. 73.5ha) is allocated for a water-based country park.

The development will be expected to address the following specific matters:

- Public access to be provided;
- Footpath and cycle link with access for major residential developments at various points of entry to be agreed with the local Highways Authority;
- A conservation management plan should be delivered to protect species and agreed prior to the commencement of development with zoned access to protect some areas from damage and disturbance.

<u>Notes</u>

BAW 2: This site was allocated in the previous 2015 local plan but has not yet been developed. The principle of development on the site has already been accepted and it is expected that development will take place within the time-period of this local plan.

BAWBURGH

Site Reference Location Allocation Area BAW2 Bawburgh and Colney lakes Water Based Country Park 73.5 ha

Greater Norwich Local Plan Carried Forward Allocation

(Also shown as commitments on other maps)

1:7,000 @ A4

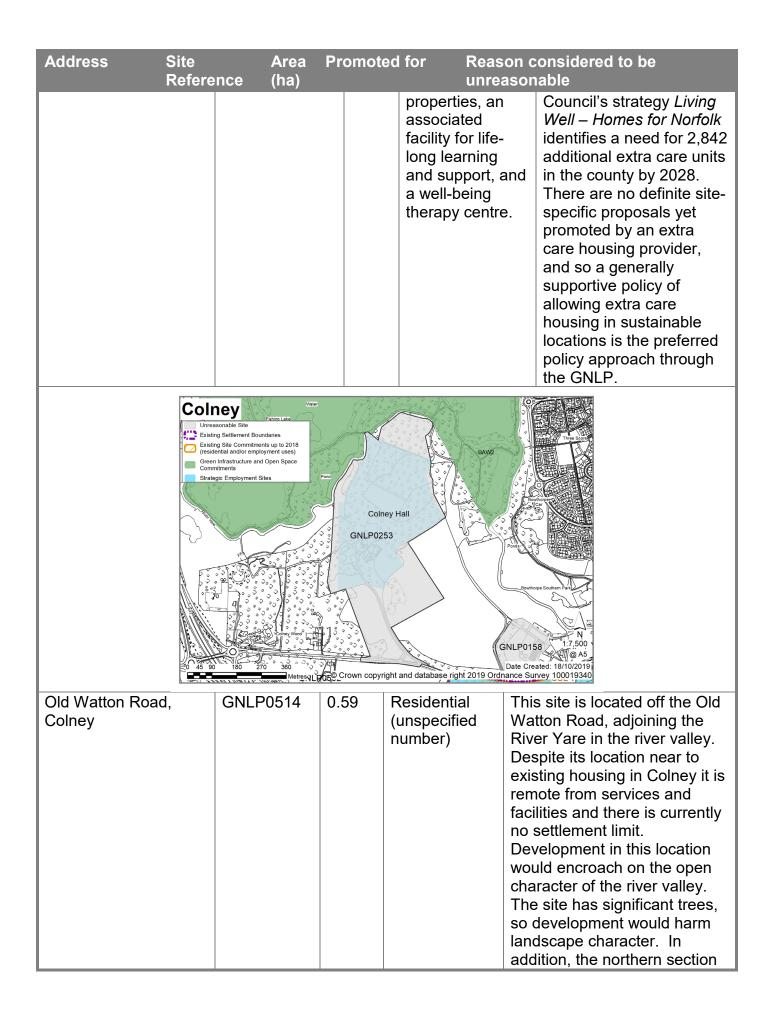
Date: 29/10/2019 BAW2 **Colney Hall** 160 240 320 ່ 080 Metres Crown copyright and database right 2019 Ordnance Survey 100019340 Carried forward Retail/Commercial Allocation Strategic Employment Site

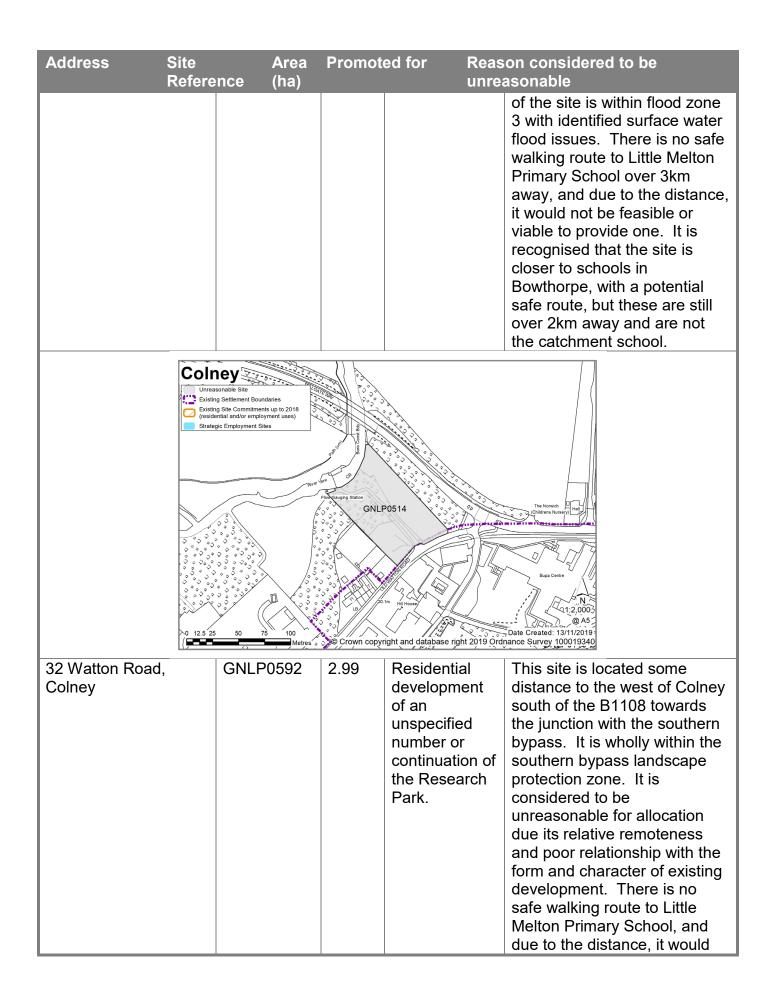
Reasonable Alternatives

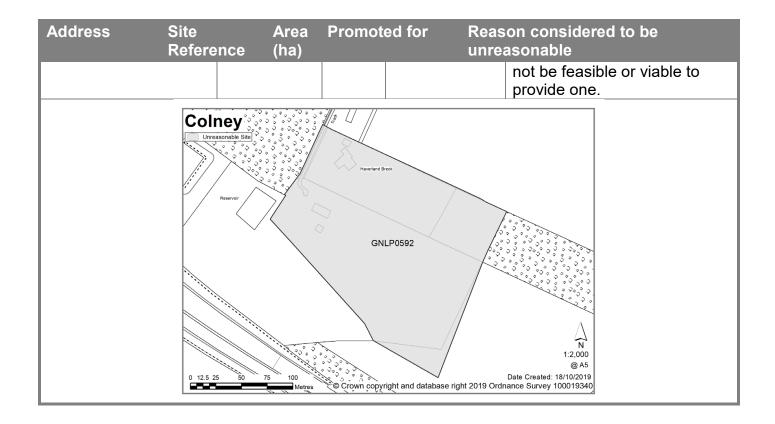
Address	Site Reference		Promoted for	Reason for not allocating						
Colney										
NO REASONABLE ALTERNATIVE SITES										

Unreasonable Sites - Residential

	Site Reference		Area Pr (ha)	Promoted for		Reason considered to be unreasonable				
Land at Hall Farm, Watton Road, Colne	эy	GNLPC)158	2.92	Residentia (unspecific number)		This site is located north of the B1108 in the river valley. It is considered to be unreasonable for allocation due its relative remoteness and poor relationship with the form and character of existing development. There is no safe walking route to Little Melton Primary School, over 3km away, and due to the distance, it would not be feasible or viable to provide one.			
Colney Bowfnorp Southern Park										
Unreasonable Site Existing Settement Boundaries Existing Settement Boundaries (residential and/or employment use) Strategic Employment Sites										
									Adjacent to NRP = 5 COL 1	
0 20 40 80 120 160 Metres Z © Crown copyright and database right 2019 Ordnance Survey 100019340										
Colney Hall, Wattor Road, Colney	1	GNLP)253	26.30	Mixed-use residentia developm proposed retirement	l ent, for 200	Currently there is no detailed evidence to quantify the need for retirement housing per se, although the County			







Unreasonable Sites – Non-Residential

