#### **BLOFIELD HEATH AND HEMBLINGTON**

The catchment of Hemblington Primary School brings Blofield Heath and Hemblington into a village cluster. The school has spare capacity and is not landlocked.

It is considered that due to the high levels of existing commitment in Blofield parish as a whole approximately 12-20 new homes are appropriate for the Blofield Heath cluster. Services in the wider parish of Blofield include primary school, village hall, food shop, public transport and a doctor's surgery.

Blofield Heath is covered by the made Blofield Neighbourhood Plan which covers the same area as that of the Blofield parish boundary. The Plan was made in July 2016 and covers the period to 2036. It contains a series of policies that look to shape development within the neighbourhood area. There are policies within the plan that will be of relevance to development and any applications that are submitted for development within the parish should have due regard to those policies.

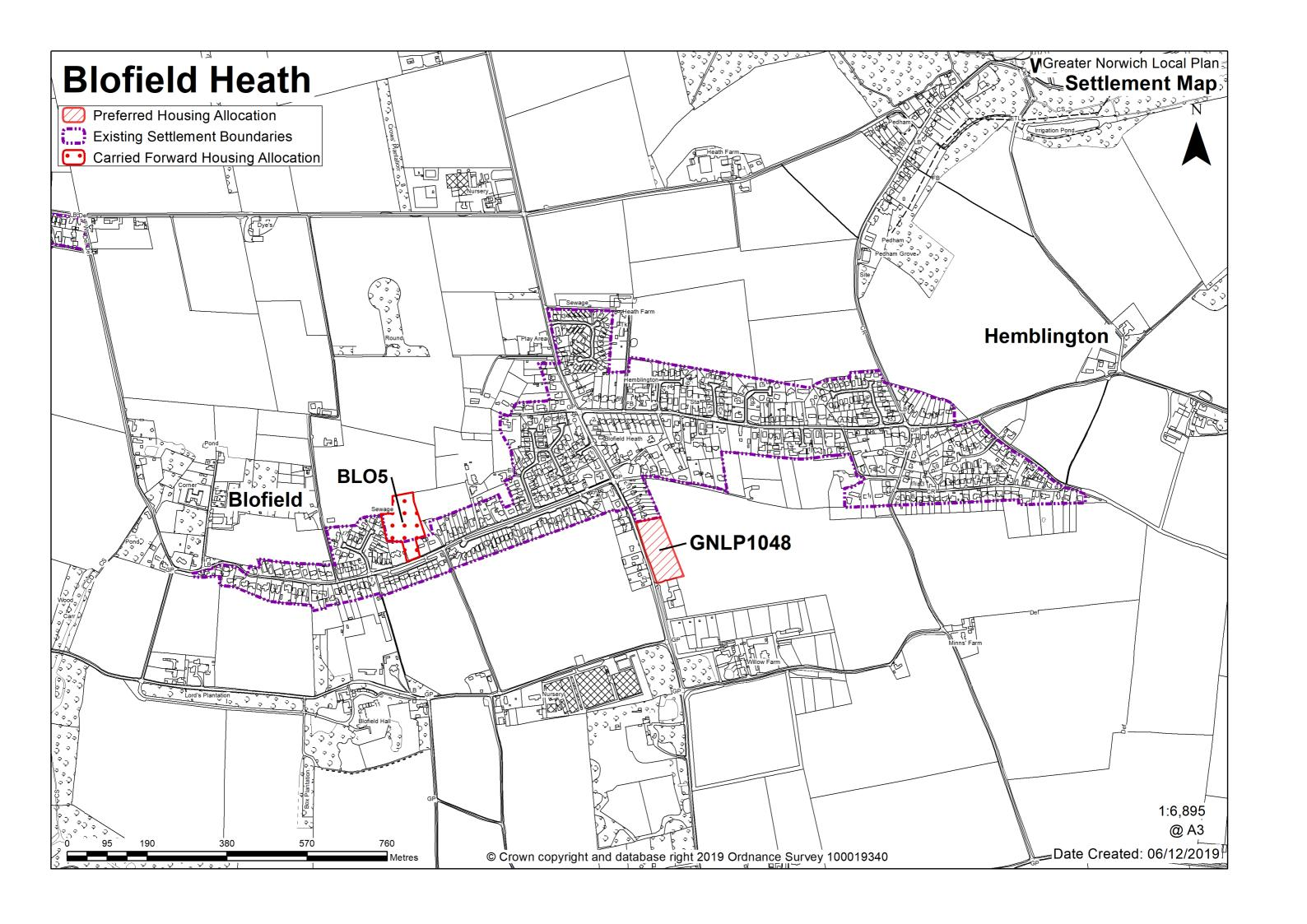
The figure of 353 quoted in the strategy refers to Blofield parish as a whole including Blofield Heath (but not Hemblington). In the settlement chapters, Blofield sites located south of the A47 have been counted in Blofield Key Service Centre; sites located north of the A47 have been counted as Blofield Heath and Hemblington village cluster. The distribution of figures between the two areas in the settlement chapters is shown in the tables below. For clarity, the figures highlighted in blue in 'Blofield Heath and Hemblington' have been counted in 'Blofield' in the strategy. This approach may be amended in the Regulation 19 version of the GNLP, comments are welcomed

Blofield Heath & Hemblington	Village Cluster
New allocations	15-20
Carried forward allocations	36 (BLO5)
PPs on other sites	Blofield Heath: 9+8+4+1+1+1+3+1=28
	Hemblington = 7
	<b>Total</b> = 28+7 <b>=35</b>
Total commitment (carried	35+36=71
forward + pp)	
Overall Total (New and	86-91
commitment)	

Blofield	Key Service Centre
New allocations	15
Carried forward allocations	163 (BLO1)
PPs on other sites	7+4+1+1+6+21+20+1+8+9+21+10+2= <b>111</b>
Total commitment (carried	163+111= <b>274</b>
forward + pp)	
Overall Total (New and	274+15=289
commitment)	
STRATEGY	289 + <mark>28</mark> + <mark>36</mark> = <b>353</b>

In Blofield Heath and Hemblington, one site is identified as a preferred option, providing for between 15-20 new homes in the cluster. There is one carried forward allocation for 36 homes (BLO5) and a total of 35 additional dwellings with planning permission on small sites. This gives a total deliverable housing commitment for the cluster of between 86 – 91 homes between 2018 – 2038.

All new and carried forward allocations are expected to address standard requirements associated with development. These vary from place to place, but are likely to include mitigations for flood risk (as well as SUDs), highways improvements, safeguarding of minerals resources, land remediation, measures to protect the environment, biodiversity, and landscape intrusion.



### **New allocation proposed**

POLICY GNLP1048 – Land east of Woodbastwick Road, Blofield Heath (approx. 0.95ha) is allocated for residential development. The site is likely to accommodate 15-20 homes, 33% of which will be affordable.

More homes may be accommodated, subject to an acceptable design and layout, as well as infrastructure constraints.

The development will be expected to address the following specific matters:

- Access (vehicular and pedestrian) from Woodbastwick Road and adequate visibility will need to be demonstrated.
- A 2.0m frontage footway will be required along with improvements to the existing footway at Mill Road and provision of a pedestrian crossing point at the Mill Road junction with Woodbastwick Road.
- Design to limit removal of roadside hedgerow and possible tree removal to provide frontage development, footpath and visibility splay to Woodbastwick Road.
- Protection measures may need to be taken for grass snakes identified on site.

#### Notes

GNLP1048: Part of this site is preferred for allocation as it is well related to the form and character of the settlement with safe pedestrian access to Hemblington Primary School and minimal other constraints. The site is allocated subject to vehicular access at Woodbastwick Road, provision of a frontage footway, improvement to existing footway at Mill Road and provision of a pedestrian crossing point at the Mill Road/Woodbastwick Road junction.

# **BLOFIELD HEATH**

Greater Norwich Local Plan
Preferred Site

Site Reference GNLP1048

Existing Settlement Boundaries

Location Land to the East of Woodbastwick Road Allocation Residential development (15-20 dwellings)

Area 0.95 ha

N 1:2,500 @ A4

Date Created: 06/12/2019 \_\_\_\_\_Ashridge Blofield Heath me House GNLP1048 0 15 30 120 ■ Metres © Crown copyright and database right 2019 Ordnance Survey 100019340 **Preferred Housing Allocation** 

### **Existing allocation carried forward**

POLICY BLO5 - Land to the north of Blofield Corner, opposite Heathway, Blofield Heath (approx. 0.9ha) is allocated for residential development. This will accommodate approximately 36 homes.

The development will be expected to address the following specific matters:

- Access (vehicular and pedestrian) via Blofield Corner Road.
- Off-site improvements to the highway network may also be necessary, including footway and cycleway improvements.

#### **Notes**

BLO5: This site was allocated in 2016 as part of the current local plan but has not yet been developed. The principle of development on the site has already been accepted and it is expected that development will take place within the new local plan time-period up to 2038. The site is considered in the calculation of the housing requirement, providing at least 36 homes reflecting planning permission given on the site (20140968 and 20162199).

# **BLOFIELD HEATH**

## Greater Norwich Local Plan **Carried Forward Allocation**

Site Reference Location

BLO<sub>5</sub>

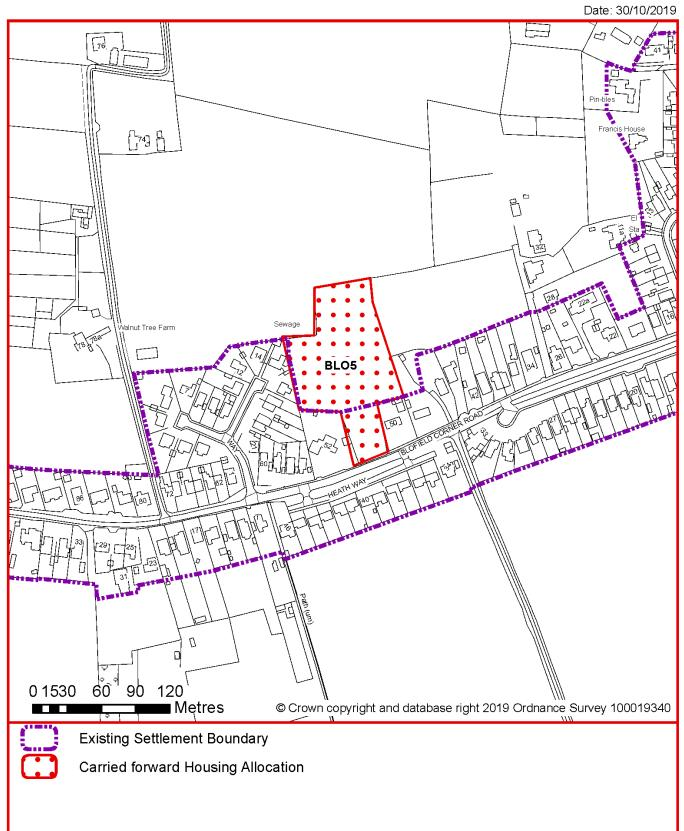
(Also shown as commitments

1:3,000

Allocation Area

Land to the north of Blofield Corner, opposite 'Heathway' on other maps) Residential Development (Approx. 36 homes)

@ A4



# **Reasonable Alternatives**

Address	Site Reference		Promoted for	Comments	
Blofield Heath and Hemblington					
NO REASONABLE ALTERNATIVE SITES					

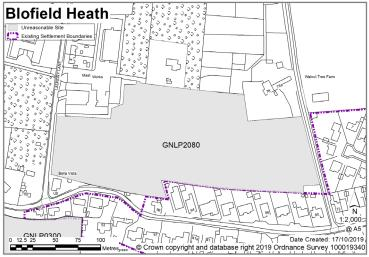
Unreasonable Sites – Residential					
Address	Site Reference	Area (ha)	Promoted for	Reason considered to be unreasonable	
Blofield Heath Blofield Nurseries, Hall Road	GNLP0099	2.85	Up to 25 dwellings	This site is considered to be unreasonable for allocation as it is located some way beyond the built edge of the village with no safe pedestrian route to Hemblington Primary School. Development of this site would not be well related to the form and character of the settlement.	
Blofield Heath  Unreasonable Site  GNLP0099  GNLP0099					

0 15 30 60 90 120  Metres © Crown copyright and database right 2019 Ordnance Survey 100019340					
Land to the west of Woodbastwick Road	GNLP0288	1.43	24 dwellings	This site is considered to be unreasonable for allocation as the planning history suggests there are access constraints which means that the site would only be suitable for small scale development off a private drive. It therefore would not be able to accommodate the	

minimum allocation size of

Address	Site Reference	Area (ha)	Promoted for	Reason considered to be unreasonable 12-15 dwellings.
	Blofield Heath Unreasonable Site Existing Settlement Boundaries  O 15 30 60 90 120  Metres	NLP0288  Heath Fari	Tree Top:  Tree Top:  Apple Trees  Apple Tre	TO T
Land east of Park Lane	GNLP0300	0.78	Residential (unspecified number)	Although this site is adjacent to the existing settlement limit it is considered to be unreasonable for allocation as there is no continuous footway to Hemblington Primary School. There is a better located site to meet the capacity of the cluster.
	Blofield Heath  Unreasonable Site Existing Settlement Boundaries  0 12.5 25 50 75 100	GNLP		N 1:2,000 @ A5 ated: 17/10/2019 vey 100019340
Dawson's Lane	GNLP2080	2.65	42 dwellings	Although this site is adjacent to the existing settlement limit it is considered to be unreasonable for allocation as there is no continuous footway to Hemblington

Address	Site Reference	Area (ha)	Promoted for	Reason considered to be unreasonable
				Primary School. There is a better located site to meet the capacity of the cluster. In addition, the proposed access to the site is currently a narrow track with an unmade surface which would need upgrading to be acceptable.



South of Blofield House	GNLP2172	3.90	85 dwellings	This site is located some way beyond the built edge of the village with no safe pedestrian route to Hemblington Primary School. Development of this site would not be well related to the form and character of the settlement.
----------------------------	----------	------	--------------	---

