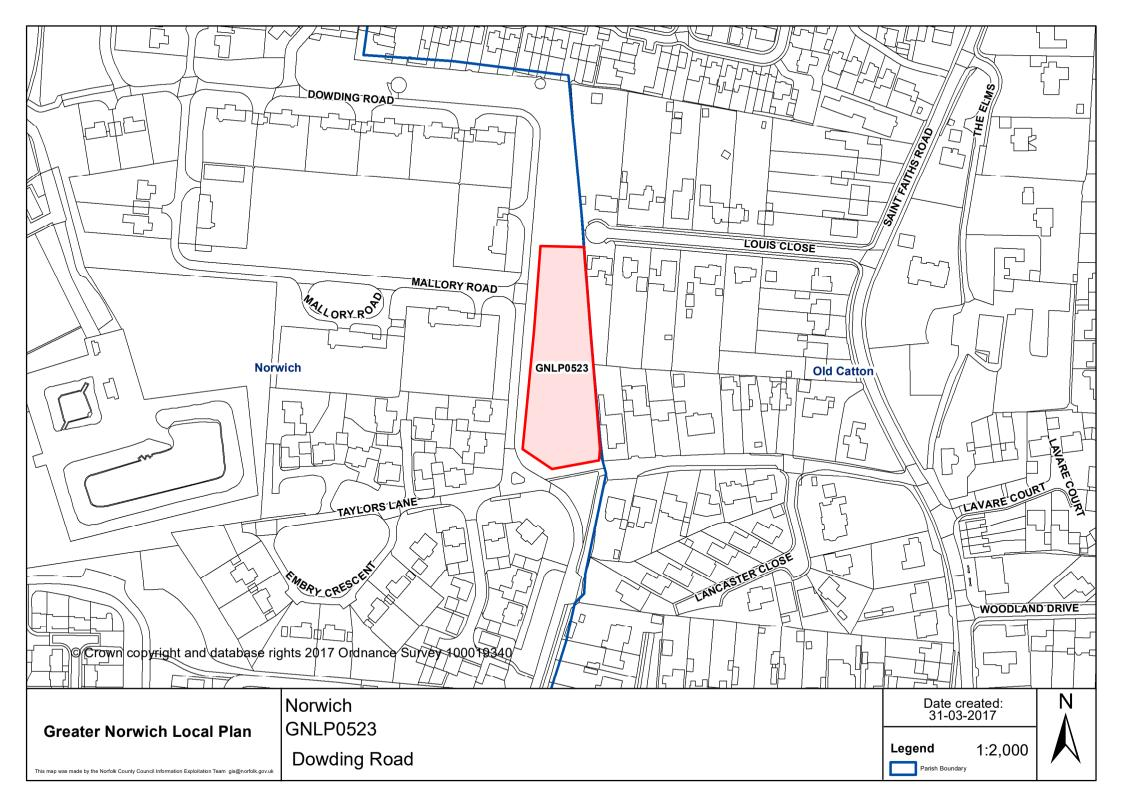
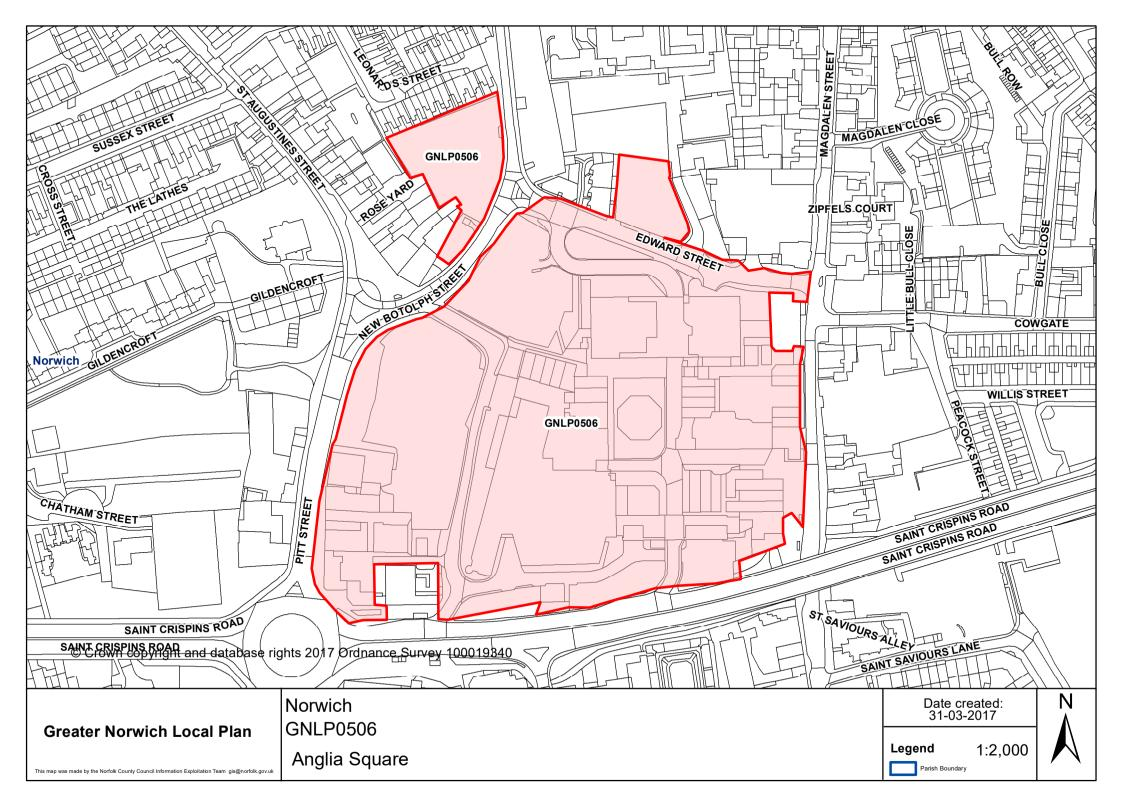
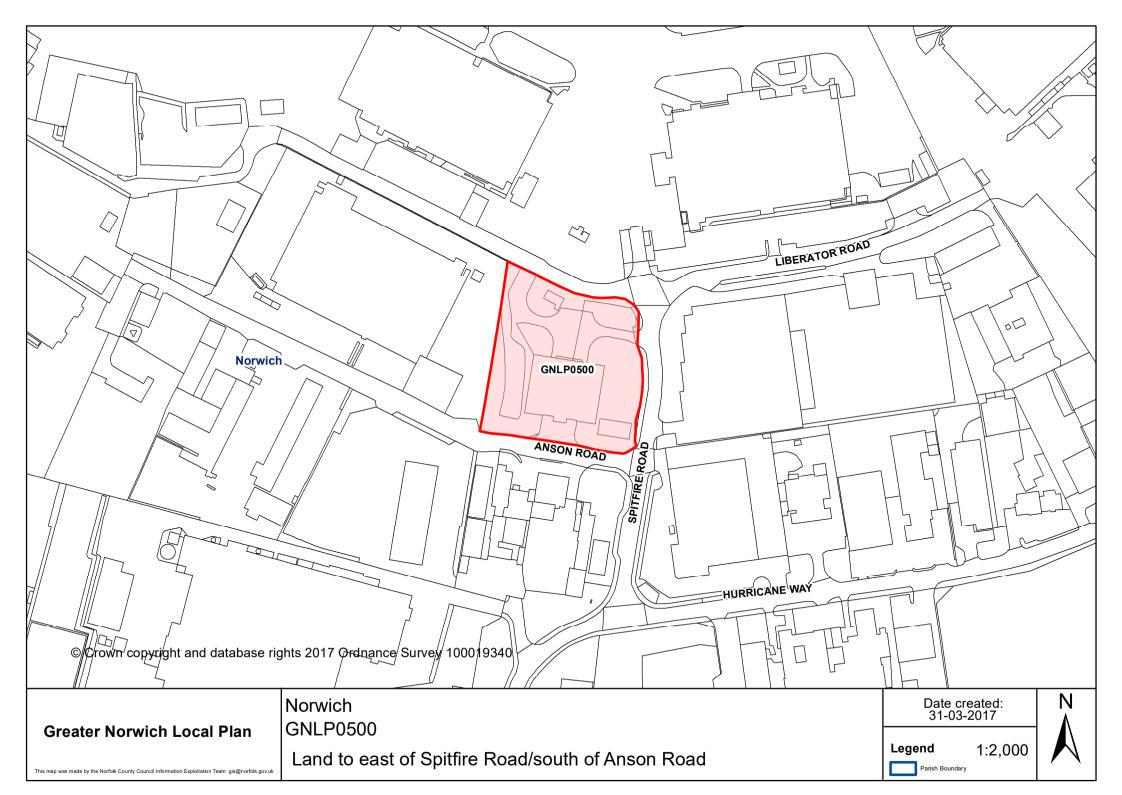
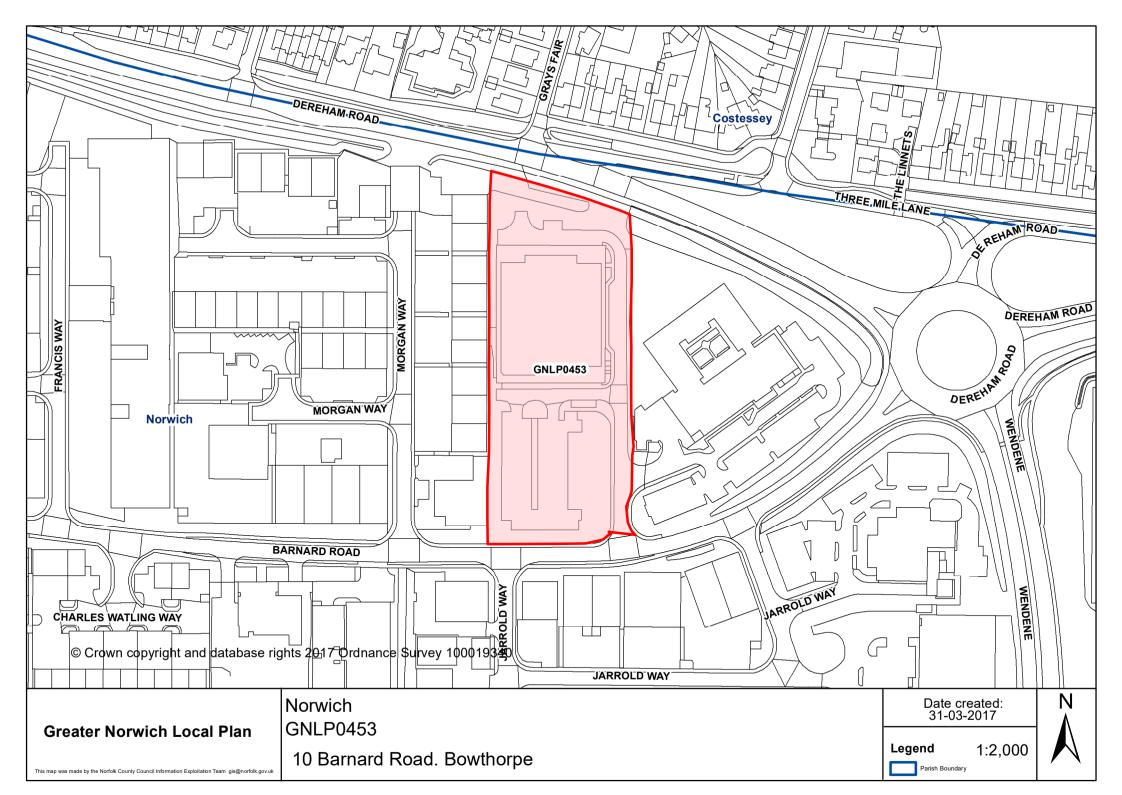


Norwich GNLP0570	RIDER HAGG		
© Crown copyright and database rights 2017 Ordnance Survey 100019340		SKELTON RO	
Greater Norwich Local Plan Norwich This map was made by the Norfok County Council Information Exploitation Team gis@norfok.govul Norwich Former Church, Heartsease Lane	Date cre 31-03-2 Legend	eated: 2017 1:2,000	N

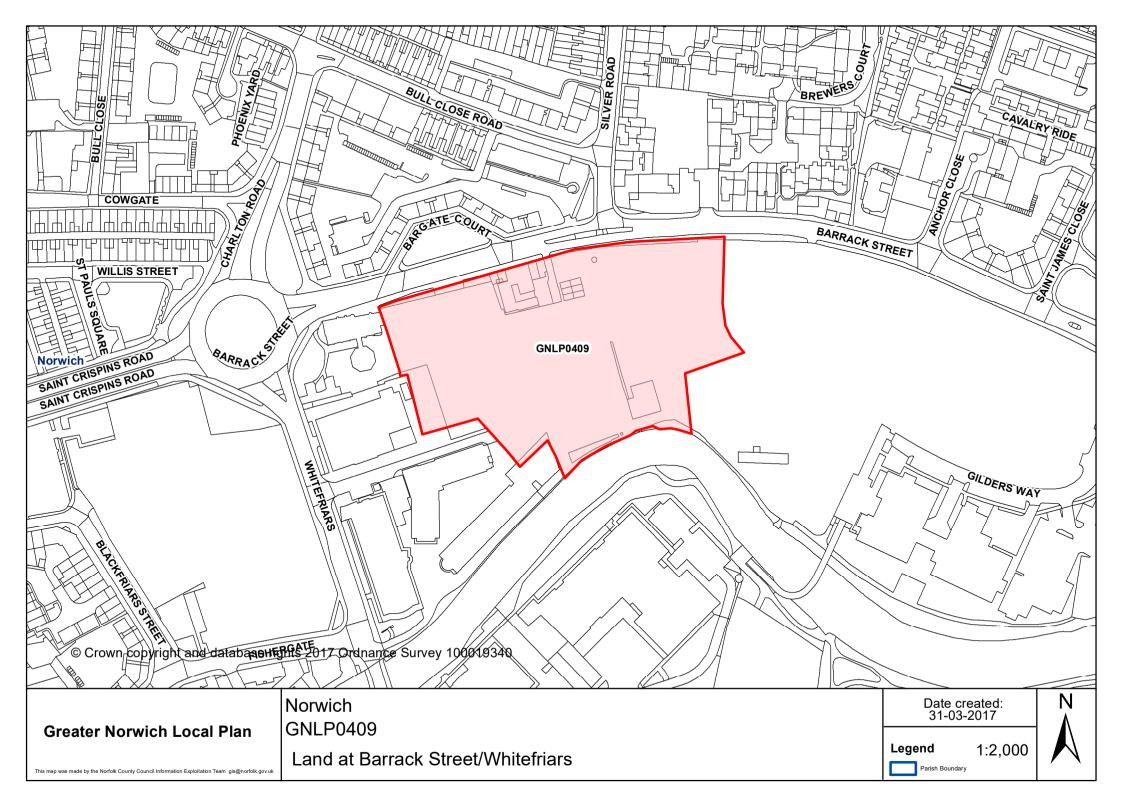


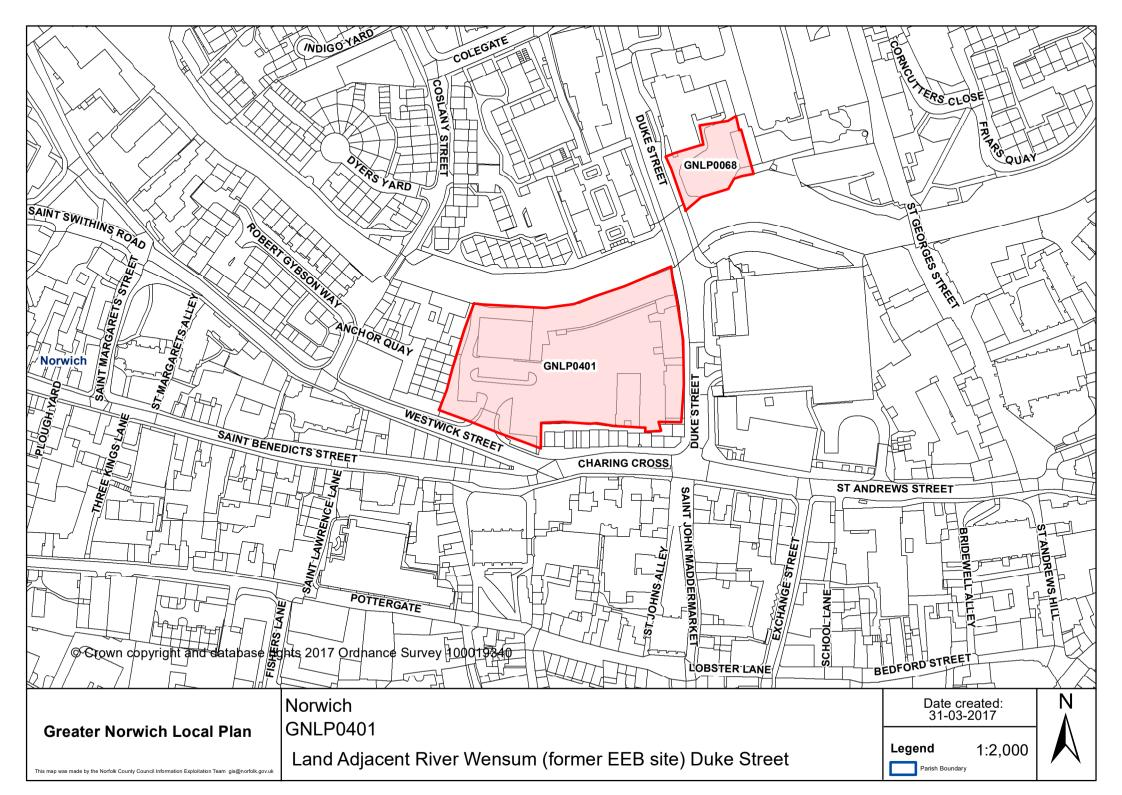


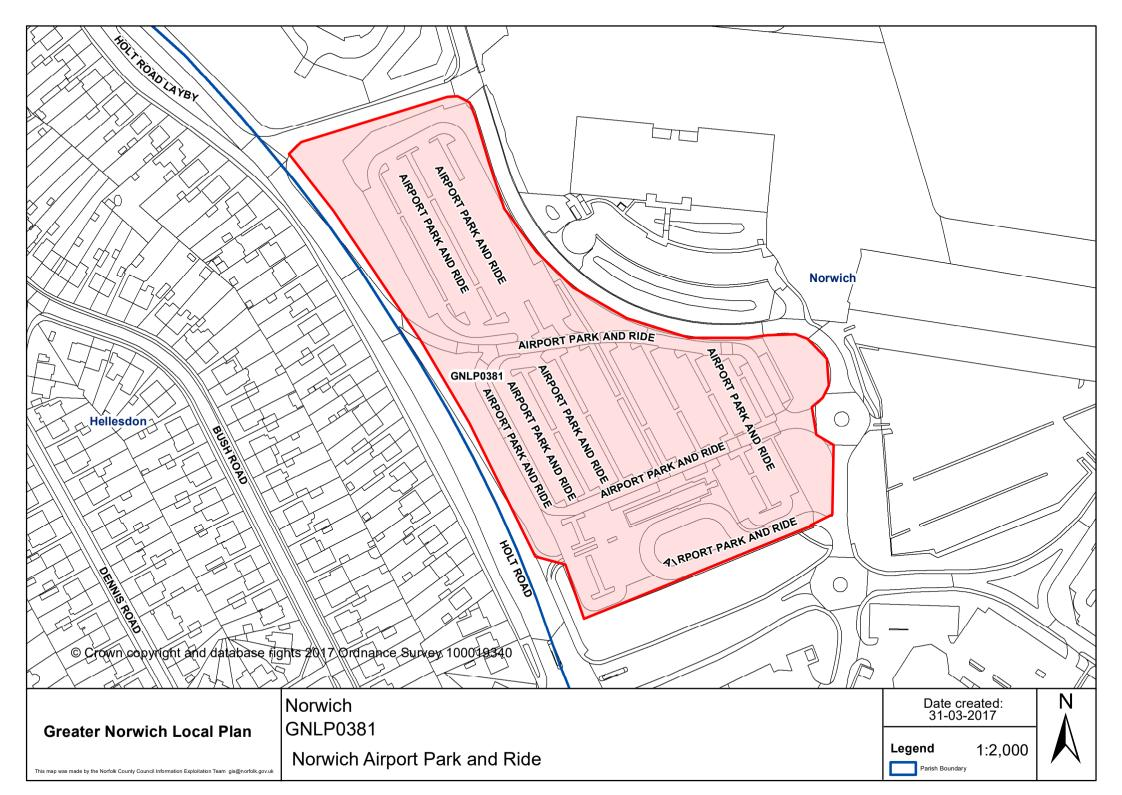


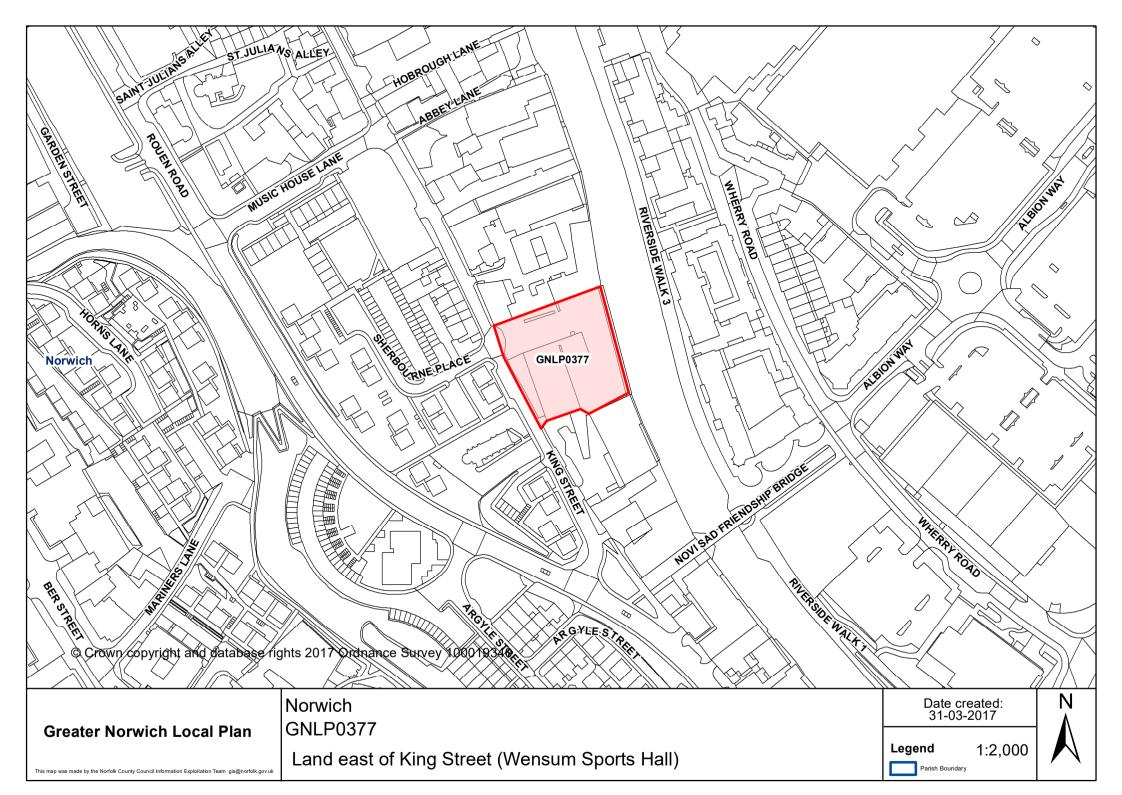


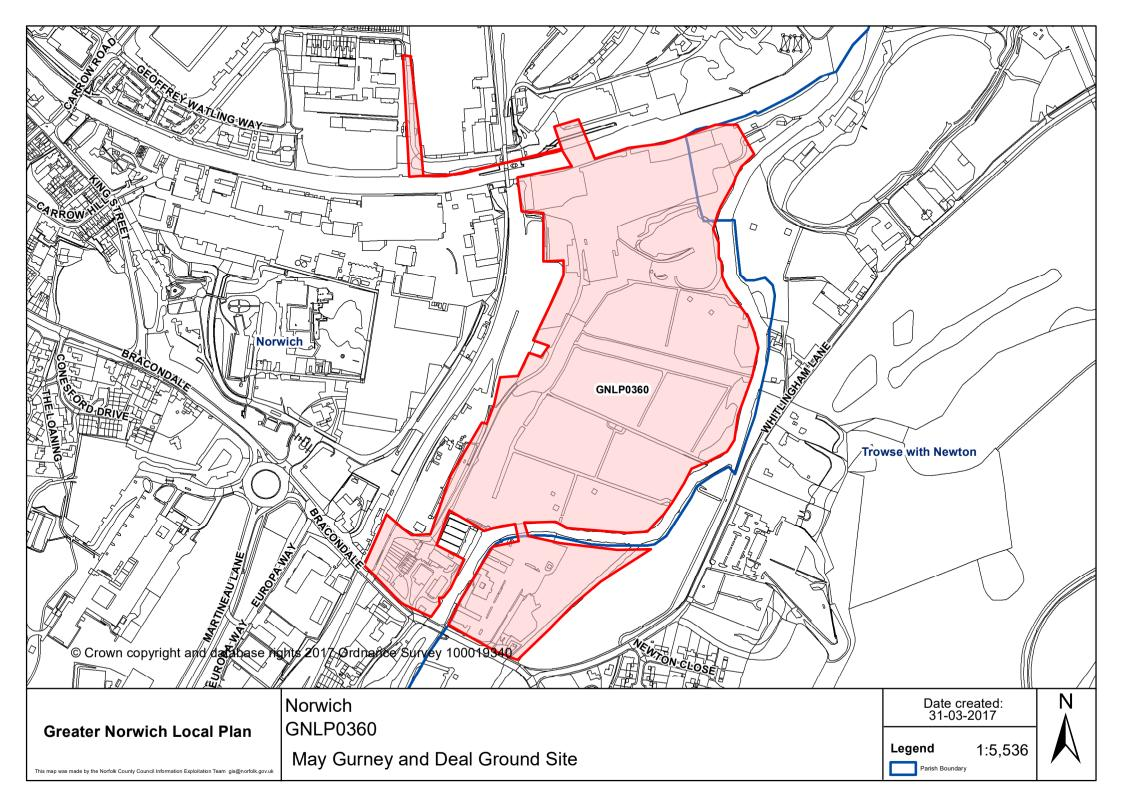
	EROONE PLACE	
NICH BUS	ETATION FOOL	BERNSTREET
Security Sec	US STATIONS: M SS STATIONS: M SS SS	HORNSTANE
	STATIONS TO ANTI- US STATIONS TO ANTI- STATIONS TO ANT	
	BULLIANE	SCOTTSTARD
Norwich		
	Challen Challe	
	A CONTROL OF THE STROAD	
Crown copyright and database ric	ghts 2017 Ordnance Survey 100019340	
Greater Norwich Local Plan	Norwich GNLP0451	Date created: N 31-03-2017
This map was made by the Norfolk County Council Information Exploitation Team gis@norfolk.gov.uk	Sentinel House. 37-45 Surrey Street	Legend 1:2,000

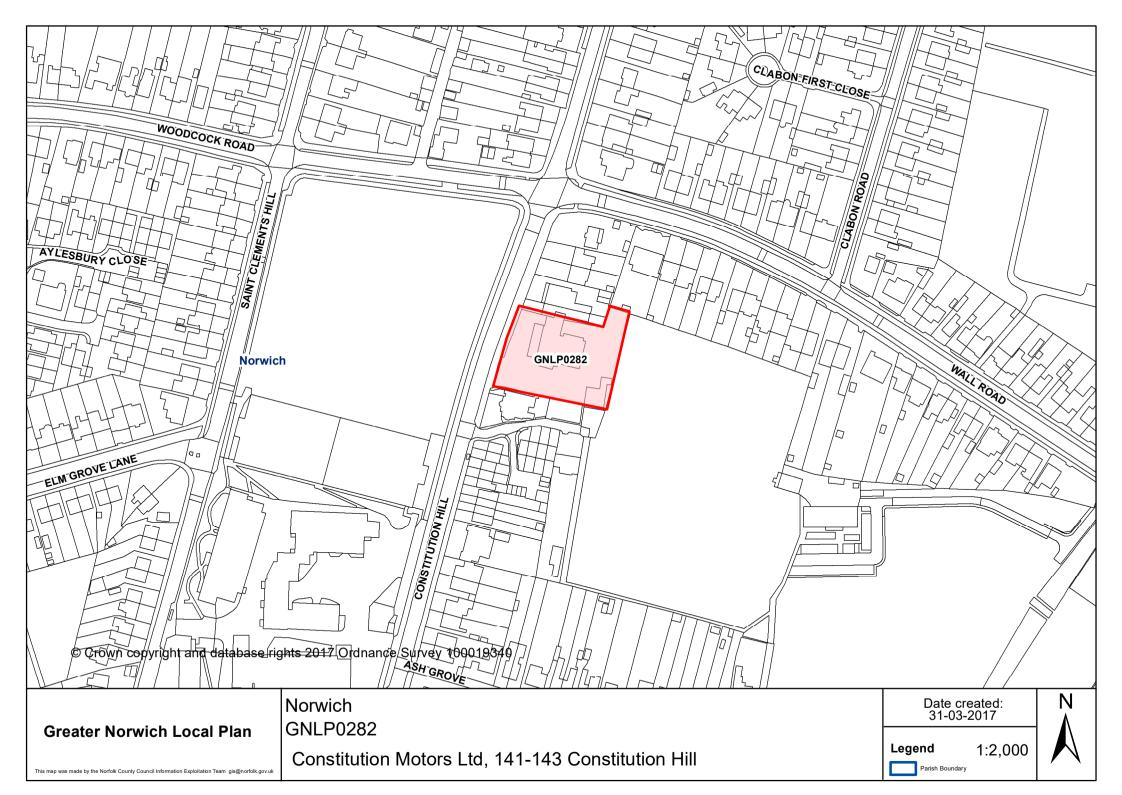


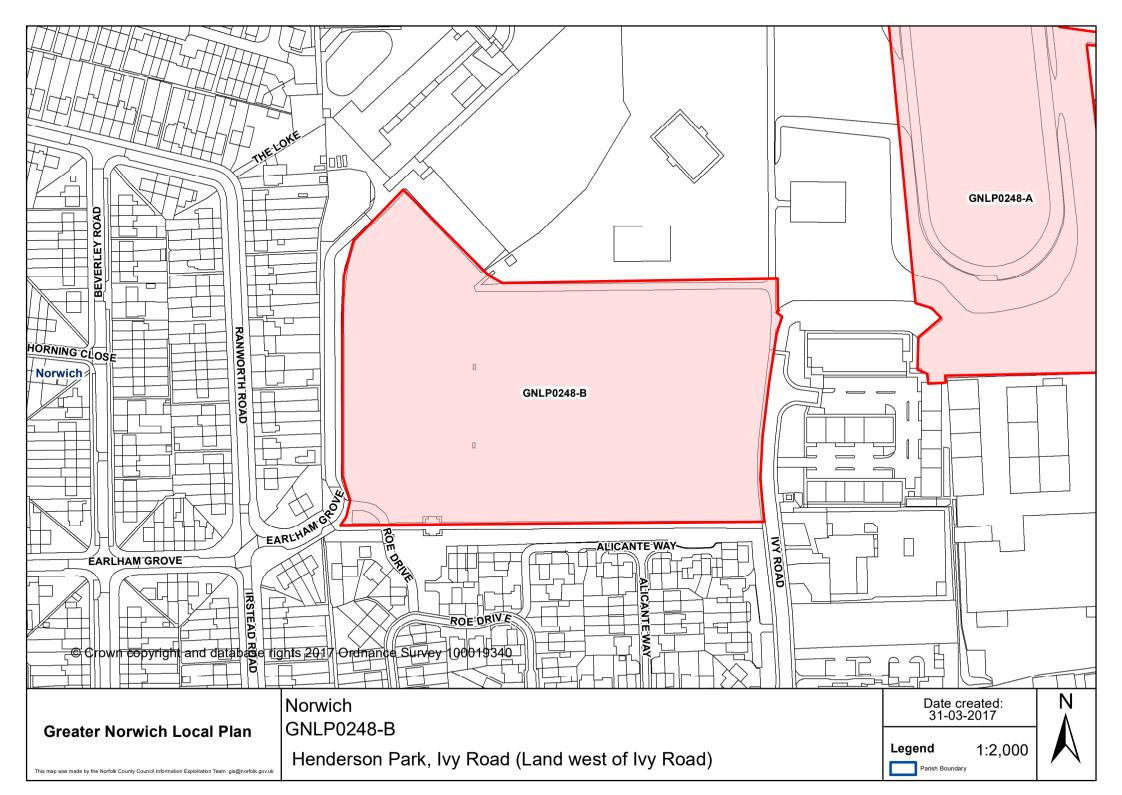


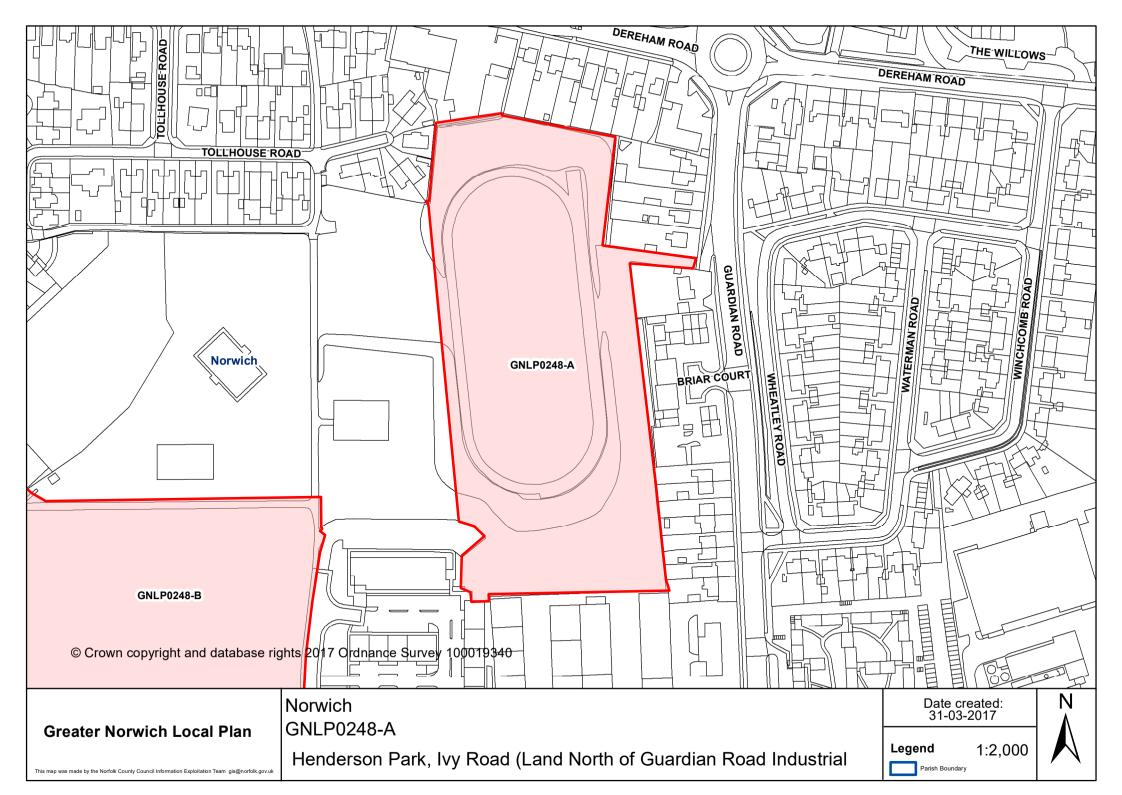




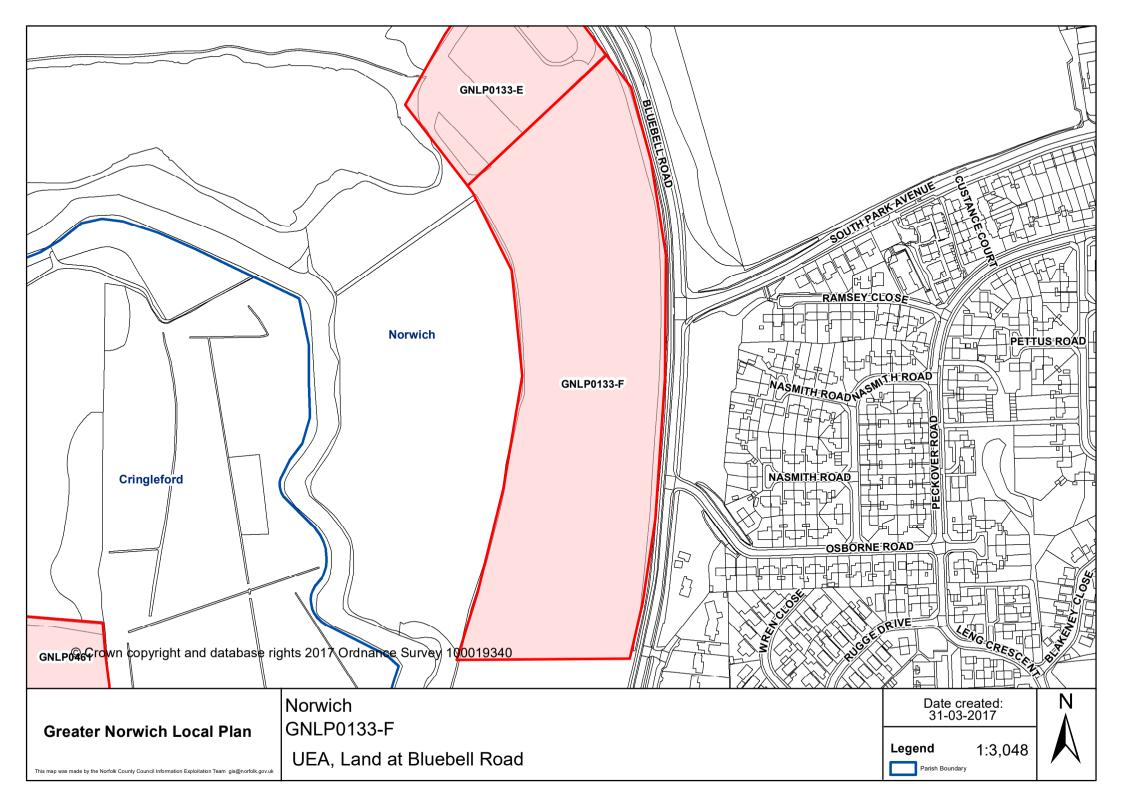


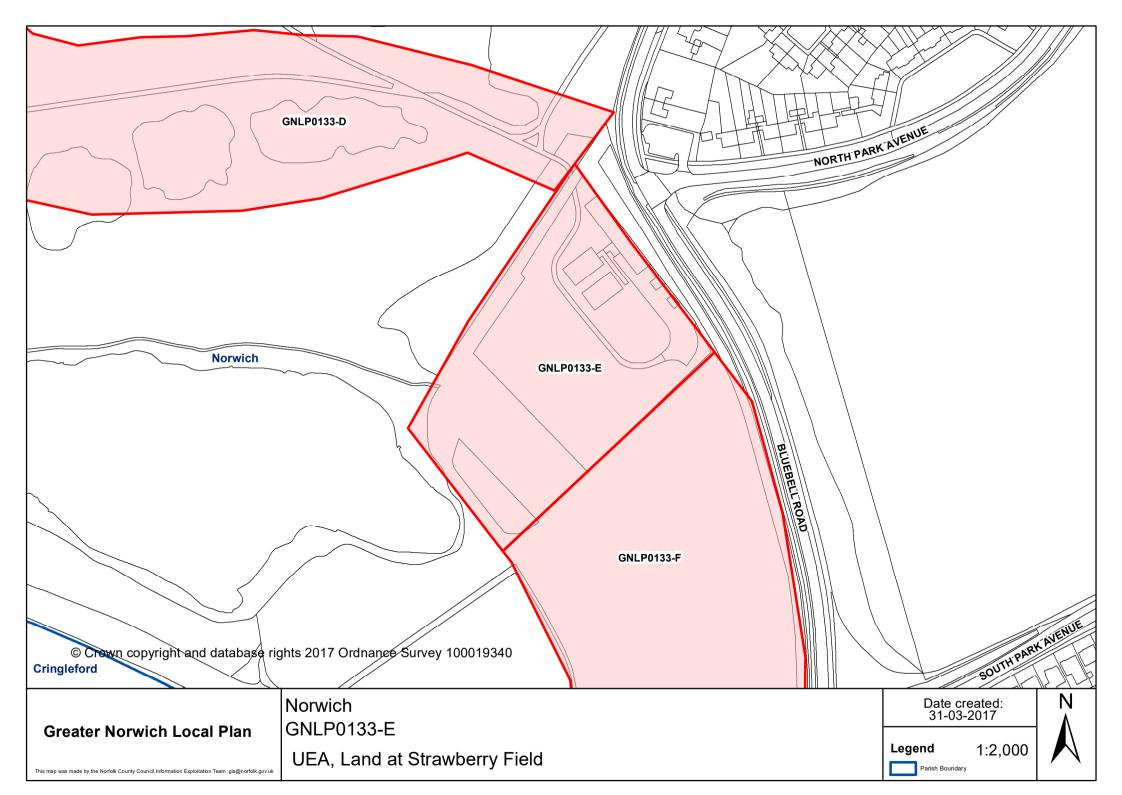






	State Provide Survey 100/19340	Bixley
	Caistor, St. Edmund	Date created: N
Greater Norwich Local Plan	Norwich GNLP0184	Date created: N 31-03-2017
	The Alders, Cooper Lane	Legend 1:2,000
This map was made by the Norfolk County Council Information Exploitation Team gis@norfolk.gov.uk		Parish Boundary





SUFFOLK ROAD Norwich		P0133-E
© Crown copyright and database rig	ghts 2017 Ordnance Survey 100019340	GNLP0133-F
Greater Norwich Local Plan	Norwich GNLP0133-D	Date created: N 31-03-2017
This map was made by the Norfolk County Council Information Exploitation Team gis@norfolk.gov.uk	UEA, Land south of Suffolk Walk	Legend 1:2,000

Crown copyright and database rights 2017 Ordnance Survey 10019340		A HALL HALL HALL HALL HALL HALL HALL HA
Greater Norwich Local Plan Norwich GNLP0133-C UEA, Cow Drive North (Blackdale Building)	Date created: 31-03-2017 Legend 1:2,000	N

© Crown copyright and database r	GILP0133B GILP0133B GILP0133B GILP0133B GILP0133B GILP0133B GILP0133B GILP0133B GILP0133B GILP0133B GILP0133B GILP0133B GILP0133B GILP0133B GILP01B GILP01B GILP013B	GNLP0133-A	
Greater Norwich Local Plan	Norwich GNLP0133-B UEA, University Drive West (Earlham Hall)	Date created: 31-03-2017 Legend 1:2,000	N

